

# City of Newton, Massachusetts

Petition: #310-23 **Public Hearing:** 10/3/23

Department of Planning and Development 1000 Commonwealth Avenue Newton, Massachusetts 02459 617-796-1120

Barney Heath Director

#### PUBLIC HEARING MEMORANDUM

September 29, 2023 DATE:

TO: City Council

FROM: Barney S. Heath, Director of Planning and Development

Katie Whewell, Chief Planner for Current Planning

Cat Kemmett, Senior Planner

SUBJECT: Petition #310-23, for SPECIAL PERMIT/SITE PLAN APPROVAL to raze an existing

attached garage and construct first and second story additions, and to construct a

second parking stall within the front setback

The purpose of this memorandum is to provide the City Council and the public with technical information and planning analysis which may be useful in the special permit decision making process of the City Council. The Planning Department's intention is to provide a balanced view of the issues with the information it has at the time of the public hearing. There may be other information presented at or after the public hearing that the Land Use Committee of the City Council will want to consider in its discussion at a subsequent Working Session.



70 Kingswood Road



Preserving the Past Planning for the Future

# I. <u>Project Description</u>

Use: Single family dwelling and attached garage, constructed circa 1930

**Lot size:** 10,528 square feet **Existing Nonconformities**: N/A

**Site:** Lot is located on the banks of the Charles River and is subject to conservation restrictions. Site has a steep downward slope of approximately 20 feet from the rear of the dwelling to the river.

**Proposal**: The petitioner seeks to raze an existing attached garage and construct first and second story additions and to construct a second parking stall within the front setback. Relief is required to construct a second parking stall in the front setback.

The Planning Department is unconcerned with the proposed second parking stall in the front setback. Due to the location of the dwelling in a sensitive wetland area with steep topography, locating an additional parking stall, as well as the addition contemplated to the side of the dwelling, elsewhere would be difficult. The petitioner has proposed permeable paver tracks which minimize the amount of additional impervious area added.

#### II. Zoning Relief Requested:

	Zoning Relief Required	
Ordinance		Action Required
§5.1.7.A	Request to allow two parking stalls in the front setback	S.P. per §7.3.3
§5.1.13		

For more details around the zoning analysis please refer to **ATTACHMENT A.** 

#### III. Criteria for Consideration per §7.8.2.C.2:

- The site is an appropriate location for the proposed additional parking stall within the front setback. (§5.1.7.A, §5.1.13, §7.3.3.C.1.)
- The additional parking stall within the front setback will adversely affect the neighborhood. (§5.1.7.A, §5.1.13, §7.3.3.C.2.)
- There will be no nuisance or serious hazard to vehicles or pedestrians. (§5.1.7.A, §5.1.13, §7.3.3.C.3.)
- Access to the site over streets is appropriate for the types and numbers of vehicles involved. (§5.1.7.A, §5.1.13, §7.3.3.C.4)
- Literal compliance with the allowed number of parking stalls within the front setback is impracticable due to the nature of the use, or the location, size, width,

depth, shape, or grade of the lot, or that such exceptions would be in the public interest or in the interest of safety or protection of environmental features. (§5.1.7.CA, §5.1.7.C, §5.1.13.)

#### IV. <u>Project Proposal and Site Characteristics</u>

The petitioner proposes to raze an existing attached garage and construct first and second story additions to the side of the dwelling. The additions proposed for the dwelling require no relief, as they comply with the by-right dimensional standards for the district regarding FAR, setback, lot coverage, etc. The addition will add 1,071 square feet of floor area, resulting in an increase in the FAR from .18 to .28 where up to .41 is allowed by right.

The removal of the garage results in a loss of one parking stall, which would leave the petitioner with only one parking stall on the property where two is required. To create the additional parking space required, the petitioner proposes to remove the existing paved driveway and widen the curb cut to 18 feet. Two parallel ribbon driveways will be constructed, resulting in a total of two parking stalls in the front setback. Adding a second stall in the front setback requires relief, as only one stall is allowed in the front setback for a single-family dwelling. The driveways will consist of two-footwide strips of pervious pavers with three feet of unpaved lawn in between.

#### **Conservation Review**

The site is located on the banks of the Charles River within a protected Riverfront Area and has a significant grade change from the front to the back of the property, sloping down from 60 feet to 43 feet close to the river. Because of the grade of the site and restrictions related to the river, the area on the lot that is possible to build on is restricted to certain portions of the property. This proposal has been reviewed and approved by the Conservation Commission (ATTACHMENT B). This approval is subject to certain conditions including:

- The work has been designed to utilize the existing degraded area of the site
- Work will not be located closer to the river than existing conditions
- The project will restore 414 square feet of lawn to naturalized Riverfront Area
- Approved mitigation planting plan

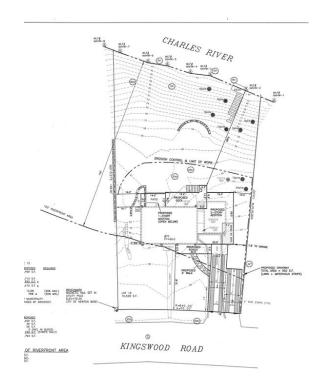
#### **Historical Review**

The existing dwelling on the site was constructed in 1930. The building was preferably preserved by the Newton Historical Commission (NHC) on May 3, 2023. On May 25, 2023, the NHC voted to approve the proposed design, and waived the demolition delay on the property (ATTACHMENT C).

# Existing Site Plan

# CHARLES RIVER

# Proposed Site Plan



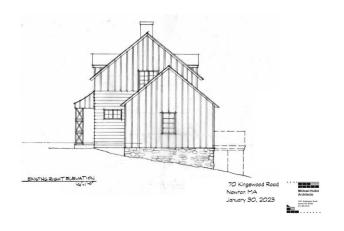
Existing Front Elevation

Proposed Front Elevation

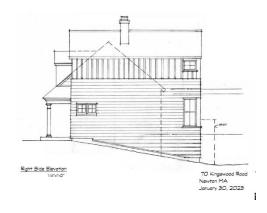




Existing Right Elevation



Proposed Right Elevation



# I. <u>Interdepartmental Review</u>

Review from other departments is not necessary/required at this time.

# II. <u>Petitioner's Responsibilities</u>

The petition is complete.

# **ATTACHMENTS:**

**ATTACHMENT A:** Zoning Review Memorandum

ATTACHMENT B: Conservation Commission Certificate of Understanding
ATTACHMENT C: Newton Historical Commission Demolition Review Decision

**ATTACHMENT D:** DRAFT Council Order



# City of Newton, Massachusetts

Department of Planning and Development 1000 Commonwealth Avenue Newton, Massachusetts 02459 Attachment<sub>n</sub>A

(617) 796-1120 Telefax (617) 796-1142 TDD/TTY (617) 796-1089 www.newtonma.gov

Barney S. Heath Director

# **ZONING REVIEW MEMORANDUM**

Date: June 23, 2023

To: John Lojek, Commissioner of Inspectional Services

From: Jane Santosuosso, Chief Zoning Code Official

Katie Whewell, Chief Planner for Current Planning

Cc: Larry Smith, Applicant

Michael Huller, Architect

Barney S. Heath, Director of Planning and Development

Jonah Temple, Deputy City Solicitor

#### RE: Request to allow parking in the front setback

Applicant: Larry Smith		
Site: 70 Kingswood Road	<b>SBL</b> : 41027 0019	
Zoning: SR3	Lot Area: 10,528 square feet	
Current use: Single-family dwelling	Proposed use: No change	

#### **BACKGROUND:**

The property at 70 Kingswood Road consists of a 10,528 square foot lot improved with a single-family dwelling constructed circa 1930. The petitioner seeks to raze an existing attached garage and construct first and second story additions, and to construct a second parking stall within the front setback, which requires a special permit.

The following review is based on plans and materials submitted to date as noted below.

- Zoning Review Application, prepared by Michael Huller, architect, dated 6/9/2023
- Plan of Land Existing Conditions, signed and stamped by Bruce Bradford, surveyor, dated 12/20/2022
- Plan of Land Proposed Conditions, signed and stamped by Bruce Bradford, surveyor, dated 2/15/2023, revised 3/3/2023, 3/24/2023, 5/15/2023
- Floor plans and elevations, prepared by Michael Huller, architect, submitted 6/9/2023
- FAR worksheet, submitted 6/12/2023


#### **ADMINISTRATIVE DETERMINATIONS:**

1. The petitioner proposes raze an existing attached garage and construct first and second story living space additions. To accommodate the parking required by the loss of the garage, the petitioner proposes to widen the curb cut to 18 feet and construct a second parking stall, resulting in two parking stalls in the front setback. Per section 5.1.7.A only one parking stall may be located in the front setback for use in conjunction with a single-family dwelling. Per section 5.1.13 a special permit is required to allow an additional parking stall in the front setback.

SR3 Zone	Required	Existing	Proposed
Lot Size	7,000 square feet	10,528 square feet	No change
Frontage	70 feet	70 feet	No change
Setbacks			
• Front	25 feet	33.6 feet	31.8 feet
• Side	7.5 feet	13.6 feet	No change
• Side	7.5 feet	12.6 feet	7.8 feet
• Rear	15 feet	>50 feet	58 feet
Height	36 feet	25.9 feet	No change
Stories	2.5	2	No change
FAR	.41	.20	.29
Max Lot Coverage	30%	9.2%	13.9%
Min. Open Space	50%	85%	78%

See "Zoning Relief Summary" below:

	Zoning Relief Required	
Ordinance		Action Required
§5.1.7.A §5.1.13	Request to allow two parking stalls in the front setback	S.P. per §7.3.3



# City of Newton, Massachusetts

# Department of Planning and Development 1000 Commonwealth Avenue Newton, Massachusetts 02459

Attachment B (617) 796-1120 Telefax (617) 796-1142 TDD/TTY (617) 796-1089 www.newtonma.gov

> Barney S. Heath Director

June 9, 2023

Larry Smith 70 Kingswood Rd Newton, MA 02466

RE:

Order of Conditions and Certificate of Understanding

SITE:

70 Kingswood Rd

DEP file:

#239-952 CORRECTION

Project:

Additions, deck, driveway, bounded planting area

Dear Mr. Smith,

Enclosed is the <u>corrected</u> Order of Conditions (the wetlands permit) for the referenced project. Minor corrections were made on pages 1, 3, and 10A. Please do the following:

- 1. Read all the conditions starting on Page 10-A.
- 2. Note that there are requirements that must be met prior to any work starting on the project.
- 3. Note that if you want to make any changes to the approved plans (see page 10A), <u>revised plans and a memo enumerating every desired plan change</u> must be uploaded to the NewGov system. The Conservation Office will review and approve the changes if/as appropriate.
- 4. <u>Upon completion of the project, submit all materials for a Certificate of Compliance</u> noted at the end of the, including:
  - WPA Form 8a: Request for Certificate of Compliance.
  - An engineered "as-built plan" showing all structure and landscape features.
  - A <u>letter from an engineer</u> stating that the project was completed in substantial compliance with the order and plans.
  - A "landscape as-built plan" signed by the landscaper.

Enclosed is the Certificate of Understanding. Please complete this form and return it to the Conservation Office.

If you have any questions, please don't hesitate to contact the office at 617-796-1134.

For the Commission,

Jennifer Steel

Jennifer Steel, Chief Environmental Planner

Enclosed: Order of Conditions; Certificate of Understanding.

CC: Wetlands Division, DEP - NERO

# Certificate of Understanding re Conditions and Restrictions in Wetlands and Buffer Zones

I, LAWRENCE M. SHITH, one of the owners of 70 KINGSWOOD ROAD (printed name) (printed street address)

I understand that the Order of Conditions (OOC) must be recorded at the Registry of Deeds and proof of recording given to the Conservation Office and Building Dept./ISD	initials Fars
I, as property owner, am responsible for all work on my property even if it is conducted by private contractors	initials ZMS
I have read and understand all the conditions in the referenced OOC:	initials ZMS
The standard and site-specific requirements PRIOR to the start of work	initials <u>FMS</u>
o the standard and site-specific requirements <u>DURING</u> work	initials <u>IMS</u>
<ul> <li>The <u>ONGOING/PERPETUAL</u> conditions for landscaping and maintenance activities on my property</li> </ul>	initials <u>LMJ</u>
If any changes are proposed to the plans approved in this Order of Conditions (page 10A), I must submit to the Conservation Office for their review and approval the revised plans and a memo enumerating the proposed changes	initials ZM

Lawn MAmth CAWRENCE M, SMITH 6-21-23 (Printed Name) (Date)

• I must request a Certificate of Compliance once all work is complete

• Even after project completion, I have ongoing obligations under this OOC

Please complete this form and return it to:

Newton Conservation Office 1000 Commonwealth Avenue Newton, Massachusetts 02459



# WPA Form 5 - Order of Conditions

Massachusetts Wetlands Protection Act M.G.L. c. 131, §40

Provided by	MassDEP:
239-952	
MassDEP F	ile#

eDEP Transaction #

Newton

City/Town

# A. General Information

Latitude and Longitude, if known:

Please note: this form has been modified with added space to accommodate the Registry of Deeds Requirements

Important: When filling out forms on computer, use only the tab key to move your cursor - do not use the return key.



Newton		
From: Conservation Con	mmission	
This issuance is for (check one):	a. 🛛 Order of Conditions b. 🗌 A	Amended Order of Condition
To: Applicant:		
Larry	Smith	
a. First Name	b. Last Name	
c. Organization		
70 Kingswood Rd		
d. Mailing Address		
Newton	MA	02466
e. City/Town	f. State	g. Zip Code
a. First Name	b. Last Name	4 100
c. Organization		
d. Mailing Address		
e. City/Town	f. State	g. Zip Code
Project Location:		
70 Kingswood Rd	Newton	
a. Street Address	b. City/Town	
Hamilar aday	41027 0019	
c. Assessors Map/Plat Num	nber d. Parcel/Lot Num	

d

d. Latitude

S

d

e. Longitude



# **WPA Form 5 – Order of Conditions**

Massachusetts Wetlands Protection Act M.G.L. c. 131, §40

Provided by MassDEP: 239-952
MassDEP File #
eDEP Transaction #
Newton
City/Town

# A. General Information (cont.)

6.	Property recorded at the Registry of Deeds for (at one parcel):  Middlesex South			ds for (attach addition 264591			
	a. County			b. Certificate Num	nber (if	registered land)	
	01084			145			
	c. Book			d. Page	•		
	<b>3. 233</b>	3/28/23		5/25/23		5/30/23	
<b>7</b> .	Dates:	a. Date Notice of Intent	Filed	b. Date Public Hearing C	losed		
8.	as needed	):		_	plan	or document references	
	b. Prepared E	Зу	<u> </u>	c. Signed and Sta	mped	by	
	d. Final Revis	sion Date		e. Scale			
	f. Additional F	Plan or Document Title				g. Date	
B.	Finding	<b>js</b>					
1.	Findings p	ursuant to the Mas	sachusetts \	Wetlands Protection	Act:		
	provided in the areas i	this application ar	d presented posed is sig	d at the public hearing gnificant to the followi	g, this	ased on the information c Commission finds that terests of the Wetlands	
a.	Public	Water Supply b.	☐ Land 0	Containing Shellfish	C.	□ Prevention of Pollution	
d.	☑ Private	e Water Supply e.	⊠ Fisher	ies	f.		
g.	⊠ Groun	dwater Supply h.	Storm	Damage Prevention	i.		
2.	This Comm	nission hereby finds	the project,	as proposed, is: (chec	k one	of the following boxes)	
Аp	<b>proved</b> sub	ject to:					
a.	standards be perform General Co that the fol	set forth in the weth ned in accordance vonditions, and any lowing conditions n	ands regula vith the Noti other specia nodify or dif	ice of Intent reference	ion or ed ab I to the ecific	rders that all work shall ove, the following iis Order. To the extent ations, or other	



# **WPA Form 5 – Order of Conditions**

Massachusetts Wetlands Protection Act M.G.L. c. 131, §40

Provided by MassDEP:
239-952
MassDEP File #
eDEP Transaction #
Newton
City/Town

# B. Findings (cont.)

#### Denied because:

b.	the proposed work cannot be conditioned to meet the performance standards set forth
	in the wetland regulations. Therefore, work on this project may not go forward unless and
	until a new Notice of Intent is submitted which provides measures which are adequate to
	protect the interests of the Act, and a final Order of Conditions is issued. A description of
	the performance standards which the proposed work cannot meet is attached to this
	Order.
	region and the contract of the

C.	the information submitted by the applicant is not sufficient to describe the site, the work
	or the effect of the work on the interests identified in the Wetlands Protection Act.
	Therefore, work on this project may not go forward unless and until a revised Notice of
	Intent is submitted which provides sufficient information and includes measures which are
	adequate to protect the Act's interests, and a final Order of Conditions is issued. A
	description of the specific information which is lacking and why it is necessary is
	attached to this Order as per 310 CMR 10.05(6)(c).

3.	☐ Buffer Zone Impacts: Shortest distance between limit of project
	disturbance and the wetland resource area specified in 310 CMR 10.02(1)(a)

a. linear feet

#### Inland Resource Area Impacts: Check all that apply below. (For Approvals Only)

mana resource Area impacts. Oncor an trial apply solon. (For Approvate Gray)					
Resource Area		Proposed Alteration	Permitted Alteration	Proposed Replacement	Permitted Replacement
4.	Bank	a. linear feet	b. linear feet	c. linear feet	d. linear feet
5. 6.	☐ Bordering Vegetated Wetland ☐ Land Under	a. square feet	b. square feet	c. square feet	d. square feet
о.	Waterbodies and Waterways	a. square feet	b. square feet	c. square feet	d. square feet
		e. c/y dredged	f. c/y dredged		
7.	☐ Bordering Land Subject to Flooding	a. square feet	b. square feet	c. square feet	d. square feet
	Cubic Feet Flood Storage	e. cubic feet	f. cubic feet	g. cubic feet	h. cubic feet
8.	☐ Isolated Land Subject to Flooding	a. square feet	b. square feet		
	Cubic Feet Flood Storage	c. cubic feet	d. cubic feet	e. cubic feet	f. cubic feet
9.		1944 a. total sq. feet	b. total sq. feet		
	Sq ft within 100 ft	1407 c. square feet	1407 d. square feet	e. square feet	f. square feet
	Sq ft between 100-	537	537		·
	200 ft	g. square feet	h. square feet	i. square feet	j. square feet

wpaform5.doc • rev 5/18/2020 Page 3 of 13



WPA Form 5 – Order of Conditions
Massachusetts Wetlands Protection Act M.G.L. c. 131, §40

Provided by MassDEP:
239-952
MassDEP File #
eDEP Transaction #
Newton
City/Town

# B. Findings (cont.)

Coastal Resource Area Impacts: Check all that apply below. (For Approvals Only)					
		Proposed Alteration	Permitted Alteration	Proposed Replacement	Permitted Replacement
10.	☐ Designated Port Areas	Indicate size ur	nder Land Unde	er the Ocean, belo	w
11.		a. square feet	b. square feet		
		c. c/y dredged	d. c/y dredged		
12.	☐ Barrier Beaches	Indicate size ur below	nder Coastal Be	eaches and/or Coa	stal Dunes
13.	☐ Coastal Beaches	a. square feet	b. square feet	cu yd c. nourishment	cu yd d. nourishment
14.	☐ Coastal Dunes	a. square feet	b. square feet	cu yd c. nourishment	cu yd d. nourishment
15.	☐ Coastal Banks	a. linear feet	b. linear feet		
16.	☐ Rocky Intertidal Shores	a. square feet	b. square feet		
17.	☐ Salt Marshes	a. square feet	b. square feet	c. square feet	d. square feet
18.	☐ Land Under Salt Ponds	a. square feet	b. square feet		
		c. c/y dredged	d. c/y dredged		
19.	Land Containing Shellfish	a. square feet	b. square feet	c. square feet	d. square feet
20.	☐ Fish Runs	Indicate size un the Ocean, and Waterways, ab	d/or inland Land	anks, Inland Bank, Under Waterbodi	Land Under es and
		a. c/y dredged	b. c/y dredged		
21.	☐ Land Subject to Coastal Storm Flowage	a. square feet	b. square feet		
22.	☐ Riverfront Area	a. total sq. feet	b. total sq. feet		
	Sq ft within 100 ft	c. square feet	d. square feet	e. square feet	f. square feet
	Sq ft between 100- 200 ft	g. square feet	h. square feet	i. square feet	j. square feet

Page 4 of 13 wpaform5.doc • rev 5/18/2020



# **WPA Form 5 – Order of Conditions**

Massachusetts Wetlands Protection Act M.G.L. c. 131, §40

Provided by MassDEP: 239-952		
MassDEP File #		
eDEP Transaction #		
Newton		
City/Town		

# B. Findings (cont.)

\* #23. If the project is for the purpose of restoring or enhancing a wetland resource area 24 in addition to the square footage that has been entered in Section B.5.c (BVW) or B.17.c (Salt Marsh) above, 1 please enter the additional amount here. 2.

Restoration/Enhancement *:	
a. square feet of BVW	b. square feet of salt marsh
. Stream Crossing(s):	
a. number of new stream crossings	b. number of replacement stream crossings

#### C. General Conditions Under Massachusetts Wetlands Protection Act

#### The following conditions are only applicable to Approved projects.

- 1. Failure to comply with all conditions stated herein, and with all related statutes and other regulatory measures, shall be deemed cause to revoke or modify this Order.
- 2. The Order does not grant any property rights or any exclusive privileges; it does not authorize any injury to private property or invasion of private rights.
- 3. This Order does not relieve the permittee or any other person of the necessity of complying with all other applicable federal, state, or local statutes, ordinances, bylaws, or regulations.
- 4. The work authorized hereunder shall be completed within three years from the date of this Order unless either of the following apply:
  - a. The work is a maintenance dredging project as provided for in the Act; or
  - b. The time for completion has been extended to a specified date more than three years, but less than five years, from the date of issuance. If this Order is intended to be valid for more than three years, the extension date and the special circumstances warranting the extended time period are set forth as a special condition in this Order.
  - c. If the work is for a Test Project, this Order of Conditions shall be valid for no more than one year.
- 5. This Order may be extended by the issuing authority for one or more periods of up to three years each upon application to the issuing authority at least 30 days prior to the expiration date of the Order. An Order of Conditions for a Test Project may be extended for one additional year only upon written application by the applicant, subject to the provisions of 310 CMR 10.05(11)(f).
- 6. If this Order constitutes an Amended Order of Conditions, this Amended Order of Conditions does not extend the issuance date of the original Final Order of Conditions and the Order will expire on <u>5/30/26</u> unless extended in writing by the Department.
- 7. Any fill used in connection with this project shall be clean fill. Any fill shall contain no trash, refuse, rubbish, or debris, including but not limited to lumber, bricks, plaster, wire, lath, paper, cardboard, pipe, tires, ashes, refrigerators, motor vehicles, or parts of any of the foregoing.



# **WPA Form 5 – Order of Conditions**

Massachusetts Wetlands Protection Act M.G.L. c. 131, §40

Provided by MassDEP: 239-952

MassDEP File #

eDEP Transaction #
Newton
City/Town

# C. General Conditions Under Massachusetts Wetlands Protection Act

- 8. This Order is not final until all administrative appeal periods from this Order have elapsed, or if such an appeal has been taken, until all proceedings before the Department have been completed.
- 9. No work shall be undertaken until the Order has become final and then has been recorded in the Registry of Deeds or the Land Court for the district in which the land is located, within the chain of title of the affected property. In the case of recorded land, the Final Order shall also be noted in the Registry's Grantor Index under the name of the owner of the land upon which the proposed work is to be done. In the case of the registered land, the Final Order shall also be noted on the Land Court Certificate of Title of the owner of the land upon which the proposed work is done. The recording information shall be submitted to the Conservation Commission on the form at the end of this Order, which form must be stamped by the Registry of Deeds, prior to the commencement of work.
- 10. A sign shall be displayed at the site not less then two square feet or more than three square feet in size bearing the words,

"Massachusetts Department	of Environmental	Protection" [or,	"MassDEP"]
"File Number	239-952	n	

- 11. Where the Department of Environmental Protection is requested to issue a Superseding Order, the Conservation Commission shall be a party to all agency proceedings and hearings before MassDEP.
- 12. Upon completion of the work described herein, the applicant shall submit a Request for Certificate of Compliance (WPA Form 8A) to the Conservation Commission.
- 13. The work shall conform to the plans and special conditions referenced in this order.
- 14. Any change to the plans identified in Condition #13 above shall require the applicant to inquire of the Conservation Commission in writing whether the change is significant enough to require the filing of a new Notice of Intent.
- 15. The Agent or members of the Conservation Commission and the Department of Environmental Protection shall have the right to enter and inspect the area subject to this Order at reasonable hours to evaluate compliance with the conditions stated in this Order, and may require the submittal of any data deemed necessary by the Conservation Commission or Department for that evaluation.
- 16. This Order of Conditions shall apply to any successor in interest or successor in control of the property subject to this Order and to any contractor or other person performing work conditioned by this Order.



# **WPA Form 5 – Order of Conditions**

Massachusetts Wetlands Protection Act M.G.L. c. 131, §40

Provided	by N	lassDi	EP:
239-952	2		
MassDFF	File	. #	

eDEP Transaction #
Newton
City/Town

# C. General Conditions Under Massachusetts Wetlands Protection Act (cont.)

- 17. Prior to the start of work, and if the project involves work adjacent to a Bordering Vegetated Wetland, the boundary of the wetland in the vicinity of the proposed work area shall be marked by wooden stakes or flagging. Once in place, the wetland boundary markers shall be maintained until a Certificate of Compliance has been issued by the Conservation Commission.
- 18. All sedimentation barriers shall be maintained in good repair until all disturbed areas have been fully stabilized with vegetation or other means. At no time shall sediments be deposited in a wetland or water body. During construction, the applicant or his/her designee shall inspect the erosion controls on a daily basis and shall remove accumulated sediments as needed. The applicant shall immediately control any erosion problems that occur at the site and shall also immediately notify the Conservation Commission, which reserves the right to require additional erosion and/or damage prevention controls it may deem necessary. Sedimentation barriers shall serve as the limit of work unless another limit of work line has been approved by this Order.
- 19. The work associated with this Order (the "Project")
  (1) ☐ is subject to the Massachusetts Stormwater Standards
  (2) ☒ is NOT subject to the Massachusetts Stormwater Standards

# If the work is subject to the Stormwater Standards, then the project is subject to the following conditions:

- a) All work, including site preparation, land disturbance, construction and redevelopment, shall be implemented in accordance with the construction period pollution prevention and erosion and sedimentation control plan and, if applicable, the Stormwater Pollution Prevention Plan required by the National Pollution Discharge Elimination System Construction General Permit as required by Stormwater Condition 8. Construction period erosion, sedimentation and pollution control measures and best management practices (BMPs) shall remain in place until the site is fully stabilized.
- b) No stormwater runoff may be discharged to the post-construction stormwater BMPs unless and until a Registered Professional Engineer provides a Certification that: *i.* all construction period BMPs have been removed or will be removed by a date certain specified in the Certification. For any construction period BMPs intended to be converted to post construction operation for stormwater attenuation, recharge, and/or treatment, the conversion is allowed by the MassDEP Stormwater Handbook BMP specifications and that the BMP has been properly cleaned or prepared for post construction operation, including removal of all construction period sediment trapped in inlet and outlet control structures; *ii.* as-built final construction BMP plans are included, signed and stamped by a Registered Professional Engineer, certifying the site is fully stabilized; *iii.* any illicit discharges to the stormwater management system have been removed, as per the requirements of Stormwater Standard 10;



# **WPA Form 5 – Order of Conditions**

Massachusetts Wetlands Protection Act M.G.L. c. 131, §40

Provided by MassDEP: 239-952
MassDEP File #

eDEP Transaction #
Newton
City/Town

# C. General Conditions Under Massachusetts Wetlands Protection Act (cont.)

*iv.* all post-construction stormwater BMPs are installed in accordance with the plans (including all planting plans) approved by the issuing authority, and have been inspected to ensure that they are not damaged and that they are in proper working condition;

v. any vegetation associated with post-construction BMPs is suitably established to withstand erosion.

- c) The landowner is responsible for BMP maintenance until the issuing authority is notified that another party has legally assumed responsibility for BMP maintenance. Prior to requesting a Certificate of Compliance, or Partial Certificate of Compliance, the responsible party (defined in General Condition 18(e)) shall execute and submit to the issuing authority an Operation and Maintenance Compliance Statement ("O&M Statement) for the Stormwater BMPs identifying the party responsible for implementing the stormwater BMP Operation and Maintenance Plan ("O&M Plan") and certifying the following:
  - i.) the O&M Plan is complete and will be implemented upon receipt of the Certificate of Compliance, and
  - ii.) the future responsible parties shall be notified in writing of their ongoing legal responsibility to operate and maintain the stormwater management BMPs and implement the Stormwater Pollution Prevention Plan.
- d) Post-construction pollution prevention and source control shall be implemented in accordance with the long-term pollution prevention plan section of the approved Stormwater Report and, if applicable, the Stormwater Pollution Prevention Plan required by the National Pollution Discharge Elimination System Multi-Sector General Permit.
- e) Unless and until another party accepts responsibility, the landowner, or owner of any drainage easement, assumes responsibility for maintaining each BMP. To overcome this presumption, the landowner of the property must submit to the issuing authority a legally binding agreement of record, acceptable to the issuing authority, evidencing that another entity has accepted responsibility for maintaining the BMP, and that the proposed responsible party shall be treated as a permittee for purposes of implementing the requirements of Conditions 18(f) through 18(k) with respect to that BMP. Any failure of the proposed responsible party to implement the requirements of Conditions 18(f) through 18(k) with respect to that BMP shall be a violation of the Order of Conditions or Certificate of Compliance. In the case of stormwater BMPs that are serving more than one lot, the legally binding agreement shall also identify the lots that will be serviced by the stormwater BMPs. A plan and easement deed that grants the responsible party access to perform the required operation and maintenance must be submitted along with the legally binding agreement.
- f) The responsible party shall operate and maintain all stormwater BMPs in accordance with the design plans, the O&M Plan, and the requirements of the Massachusetts Stormwater Handbook.



# **WPA Form 5 – Order of Conditions**

Massachusetts Wetlands Protection Act M.G.L. c. 131, §40

Provided by MassDEP: 239-952
MassDEP File #

eDEP Transaction #
Newton
City/Town

# C. General Conditions Under Massachusetts Wetlands Protection Act (cont.)

- g) The responsible party shall:
  - Maintain an operation and maintenance log for the last three (3) consecutive calendar years of inspections, repairs, maintenance and/or replacement of the stormwater management system or any part thereof, and disposal (for disposal the log shall indicate the type of material and the disposal location);
  - 2. Make the maintenance log available to MassDEP and the Conservation Commission ("Commission") upon request; and
  - 3. Allow members and agents of the MassDEP and the Commission to enter and inspect the site to evaluate and ensure that the responsible party is in compliance with the requirements for each BMP established in the O&M Plan approved by the issuing authority.
- h) All sediment or other contaminants removed from stormwater BMPs shall be disposed of in accordance with all applicable federal, state, and local laws and regulations.
- i) Illicit discharges to the stormwater management system as defined in 310 CMR 10.04 are prohibited.
- j) The stormwater management system approved in the Order of Conditions shall not be changed without the prior written approval of the issuing authority.
- k) Areas designated as qualifying pervious areas for the purpose of the Low Impact Site Design Credit (as defined in the MassDEP Stormwater Handbook, Volume 3, Chapter 1, Low Impact Development Site Design Credits) shall not be altered without the prior written approval of the issuing authority.
- I) Access for maintenance, repair, and/or replacement of BMPs shall not be withheld. Any fencing constructed around stormwater BMPs shall include access gates and shall be at least six inches above grade to allow for wildlife passage.

Special Conditions (if you need more space for additional conditions, please attach a text document):

See attached "Findings and Special Conditions of the Newton Conservation Commission" pages 10-A et seq.

20. For Test Projects subject to 310 CMR 10.05(11), the applicant shall also implement the monitoring plan and the restoration plan submitted with the Notice of Intent. If the conservation commission or Department determines that the Test Project threatens the public health, safety or the environment, the applicant shall implement the removal plan submitted with the Notice of Intent or modify the project as directed by the conservation commission or the Department.



# WPA Form 5 – Order of Conditions

Massachusetts Wetlands Protection Act M.G.L. c. 131, §40

Provided by MassDEP: 239-952
MassDEP File #
eDEP Transaction #
A:

# D. Findings Under Municipal Wetlands Bylaw or Ordinance

1.	ls a	municipal wetlands bylaw or ordinance applicable? 🔲 Yes 🛛 🛛 N	0
2.	The	Newton hereby finds (check on Conservation Commission	e that applies):
<ul> <li>a.</li></ul>			s set forth in a
		City Floodplain Ordinance	22-22
	•	1. Municipal Ordinance or Bylaw	2. Citation
	1	Therefore, work on this project may not go forward unless and until a re Intent is submitted which provides measures which are adequate to me standards, and a final Order of Conditions is issued.	
	(	☐ that the following additional conditions are necessary to comply with ordinance or bylaw:	
		City Floodplain Ordinance	22-22
		1. Municipal Ordinance or Bylaw	2. Citation
3.	cond	Commission orders that all work shall be performed in accordance with ditions and with the Notice of Intent referenced above. To the extent the ditions modify or differ from the plans, specifications, or other proposals Notice of Intent, the conditions shall control.	at the following
		special conditions relating to municipal ordinance or bylaw are as follow e space for additional conditions, attach a text document):	ws (if you need
		es" above is checked, please see attached "Findings and Special Condition Conservation Commission" pages 10-A et seq.	litions of the

wpaform5.doc • rev 5/18/2020 Page 10 of 13

#### Findings (considered as and given equal status as site-specific conditions)

Site:

70 Kingswood Rd, Newton, MA

Owner:

Larry Smith

Applicant:

same as above

70 Kingswood Rd, Newton, MA 02466

larry.lmsmith@gmail.com | larry@paddleboston.com | 617-893-0735

Representative:

Zoe Krouner, Goddard Consulting LLC

291 Main Street, Suite 8 Northborough, MA 01532

zoe@goddardconsulting.com | 508-393-3784

Date of Issuance:

May 30, 2023

Existing Conditions: Single-family home on 10,528 sf lot, with associated site features, on the banks of the Charles River

<u>Approved Project Purpose:</u> Remove existing garage, two porches, deck, and driveway; construct a new deck, one 1-story addition (open below), one 2-story addition, driveway (lawn + impervious strips), porch and walkway

#### Approved Project Summary:

- · Build new deck and additions, new driveway, bounded mitigation planted area
- · Remove one 15" pine tree
- · Existing to remain trees will be cared for according to an arborist plan from Ethical Tree Services, cited below
- · A bounded mitigation planting plan will be planted

#### **Final Approved Plans**

- Plan of Land in Newton, MA, 70 Kingswood Rd Proposed Additions, by Everett M Brooks Co, stamped and signed by Bruce Bradord, PLS, last revision 5/15/23
- Riverfront Enhancement Planting Plan, Goddard Consulting, scale 1"=10', dated 5/15/23
- Arborist report "Conservation of White Pine Trees during construction addition/renovation" from Ethical Tree Services, dated 5/15/23

#### Plan Revisions

- Any required or desired changes to the above approved plans shall be requested via new proposed plans and a memo
  indicating all proposed plan changes. Relatively minor changes resulting in the same or decreased impacts may be
  administratively approved. If the project purpose or scope changes substantially, the Commission may require an
  amended OOC or new Notice of Intent.
- The Newton Conservation Commission retains the right to require the submittal of additional information or impose additional conditions deemed necessary to ensure the protection of wetland resource areas.

#### Jurisdiction and Reasons for Approval (Impact Analysis)

- Riverfront Area: 1944 sf of alteration were permitted; degraded area will increase by 157 sf.
  - o The work has been designed to utilize the existing degraded area.
  - o The work is not located closer to the river than existing conditions.
  - o The project will restore 414 sq ft of lawn to naturalized Riverfront Area.
- · Stormwater Management Standards have been met by:
  - Exempt from stormwater standards.
- Protective measures include:
  - o No work is proposed within 25-feet of any wetland resources.
  - o Fertilizers shall be of low-nitrogen content and be used in moderation.
  - o No pesticides shall be used.
  - o Exterior lighting shall be "dark sky" compliant.
  - The required Riverfront Area mitigation planting area shall be maintained in perpetuity.

# Findings and Site-Specific Conditions of the Newton Conservation Commission DEP #239-952, 70 Kingswood Road, Additions, Decks, Driveway, Bounded Planting Area

<u>Conclusion</u>: The site is already developed. Denser construction (even with a slightly larger degraded footprint), when
mitigated with a robust planting area, will have no adverse ecological impact and will likely improve the ecological
health of the area.

Limit of Work: The sediment control line shall be the limit of work.

<u>Work shall be immediately halted</u> on the site if an Agent of the Commission or DEP determines that any of the work is not in compliance with this Order of Conditions or Special Conditions.

<u>Responsibility</u>: Should any damage occur during the project, the applicant or any successor shall be responsible for the full cost of restoration of the wetland to the satisfaction of the Commission.

In case of emergencies, problems, or questions, contact: Jennifer Steel: 617-796-1134.

#### Site-Specific Conditions Prior to the Start of Work

- 21. The applicant must schedule and attend a <u>pre-construction site visit</u> with the applicant, construction supervisor and Conservation agent, to review and provide the following.
  - a. A signed Certificate of Understanding (attached to the Order of Conditions cover letter).
  - b. Contact information (for working and non-working hours) for those responsible for site compliance.
  - c. The anticipated timeline.
  - d. <u>Proof of Recording the Order</u> (Note: the proof of recording must be submitted to the Conservation Office through the City's online permitting system.)
  - e. <u>DEP File number sign</u> (minimum size 2'x2', clearly visible from the street)
  - f. Sedimentation/erosion controls (properly installed in the correct locations)
  - g. <u>Protection of all trees and shrubs</u> that are due to remain within the limit of work and as necessary outside the limit of work. This may include orange snow fence installed at the dripline, mulch and plywood sheets over the roots, and/or boards tied to the trunk.
- 22. To ensure broad understanding of and compliance with this Order, the applicant must:
  - a. Ensure that a copy of the approved plans and Order of Conditions is always on-site and available.
  - b. Ensure that all personnel performing the permitted work are aware of the permit's terms and conditions.
  - c. <u>Include this document in all contracts</u>, <u>subcontracts</u>, <u>and specifications</u> associated with the proposed work. Thereafter, the contractor will be held jointly liable for any violation of this Order.

#### Site-Specific Conditions During Work

- 23. A copy of the approved <u>plans and Order of Conditions shall be always on-site and available</u>. All contractors must adhere to the approved plan and conditions.
- 24. Erosion controls:
  - a. Erosion controls must be inspected and maintained during construction; any breach shall be remediated.
  - b. An adequate supply of extra erosion control materials shall be stored on-site.
  - c. City streets shall be kept clean and catch basins in the immediate area shall be protected from sediment.
  - d. Erosion control shall remain in place until the Conservation Office provides written authorization for removal.
- 25. <u>Tree protection must be undertaken as outlined in the 5/15/2023 memo from Ethical Tree Services. Additional tree protection for the oaks in the back yard must be installed (e.g., orange snow fencing at the drip line).</u>
- 26. "Good housekeeping practices" shall be implemented at all times, including:
  - a. appropriate limits to stormwater discharges
  - b. appropriate stockpile area management
  - c. appropriate limits to vehicle refueling, washing, etc.
  - d. appropriate litter management
  - e. appropriate controls for tire tracking
- 27. Concrete washout, if any occurs on-site, must be discharged to a self-contained basin and disposed of properly.
- 28. The bounded Riverfront Area mitigation planting area must:
  - a. Be installed in compliance with the approved plans (desired changes must be approved by the Conservation office in advance)

- b. Be installed in such a manner as to replicate to the maximum extent practical a diverse ecological system, provide habitat for native species. Plants must be installed just below grade (not in elevated mounds) to maximize water retention and result in natural grades.
- c. Be installed under the direction of a qualified wetland consultant to ensure proper installation, proper placement, and appropriate and even filling of the entire mitigation area.
- d. Include 5 native trees 100 % of which are well-established and thriving after 2 growing seasons
- e. Include 5 native shrubs 100 % of which are well-established and thriving after 2 growing seasons
- f. Include 60 native spreading herbaceous/groundcover plants with 75 % coverage that is well-established and thriving after 2 growing seasons
- g. Be bounded, as shown on the plans, with bounds that: (1) are 4"x4"x36" stone or concrete post, (2) have instructive language regarding the required protection, (3) have at least 6" maintained above grade, and (4) are placed at every boundary corner and never more than 20 feet apart.
- h. Be maintained in such a manner as to replicate to the maximum extent practical a diverse ecological system and provide habitat for native species.
- i. Be managed to control/minimize invasive species for the life of this permit. If herbicides are used, the manufacturer's recommended directions must be followed.
- j. Be monitored for two growing seasons; send descriptive season-end monitoring reports (with photographs) sent to the Conservation Office.
- k. Be maintained, in perpetuity, in its effectively natural condition.
- 29. If any <u>trees intended to be protected within the project area die within 2 years of the start of construction as a result of the construction</u> or have been demonstrably harmed by construction activities, they shall be replaced at a ratio of 2:1 with native canopy saplings (of roughly 2 caliper inches).
- 30. The Applicant must inform the Commission of <u>any violation of this Order and any other project related spill or accident</u> that may impact wetland resource areas as soon as possible and at least by the end of the business day and must take appropriate action to mitigate impacts from such spill or accident.

#### Site-Specific Conditions After Work has been Completed

- 31. The applicant must apply for a Certificate of Compliance in accordance with DEP Condition #12, by submitting:
  - a. A completed "Request for Certificate of Compliance (WPA Form 8A)."
  - An <u>as-built plan</u> signed and stamped by a professional engineer and/or land surveyor registered in Massachusetts. This plan must include all structures, hardscape, grading (topography), mature trees, landscape features and plantings.
  - c. A <u>written statement from a Professional Engineer</u> registered in Massachusetts certifying that the work has been completed in substantial compliance with this Order of Conditions and the approved plans referenced herein (or approved revisions). If the completed work differs from that in the approved plans and conditions, the report must specify how the project differs.
  - d. As-built plan and letter from a landscaper certifying compliance with the approved planting scheme.

# Site-Specific Perpetual Conditions (they shall not expire upon the issuance of a Certificate of Compliance)

- 32. To protect the water quality of area wetlands, fertilizers shall be of low-nitrogen content and be used in moderation
- 33. To protect the full suite of benefits of area wetlands, wildlife, and native insects and pollinators, no pesticides shall be used.
- 34. To protect wetland wildlife, exterior lighting shall:
  - a. be "dark sky" compliant -- i.e., shielded to prevent any "up lighting" and "backlighting", focused, and directed so as not to illuminate any part of the wetland.
  - b. have limited blue content to decrease skyglow and disruption of diurnal animals
  - c. be switched off when not in active use
  - d. not exceed the illumination shown on the approved photometric plan sheet
- 35. The required Riverfront Area <u>mitigation planting area shall be maintained in perpetuity</u> in its predominantly natural condition so as to replicate to the maximum extent practical a diverse ecological system and provide habitat for native species as per 310 CMR 10.58, and shall remain bounded with the bounds exposed at least 6 inches.



# WPA Form 5 – Order of Conditions

Massachusetts Wetlands Protection Act M.G.L. c. 131, §40

Provided by MassDEI		
239-952		
MassDEP File #		

eDEP Transaction #
Newton
City/Town

# E. Signatures

This Order is valid for three years, unless otherwise specified as a special condition pursuant to General Conditions #4, from the date of issuance.

Please indicate the number of members who will sign this form.

This Order must be signed by a majority of the Conservation Commission.

5/30/23

1. Date of Issuance

5

2. Number of Signers

The Order must be mailed by certified mail (return receipt requested) or hand delivered to the applicant. A copy also must be mailed or hand delivered at the same time to the appropriate Department of Environmental Protection Regional Office, if not filing electronically, and the property owner, if different from applicant.

I, Jennifer Steel, Chief Environmental Planner of the City of Newton, am authorized to execute on behalf of the members of the City of Newton Conservation Commission all Determinations of Applicability, Orders of Condition, and Certificates of Compliance pursuant to the Commission's vote dated April 2, 2020, and recorded with the Middlesex South District Registry of Deeds in Book 74537, Page 433.

Jennoge	1 Stal 5730/23
	and 6/9/23
Signature	Printed Name
Signature	Printed Name
s/ Susan Lunin	Susan Lunin
Signature	Printed Name
s/ Jeffery Zabel	Jeffery Zabel
Signature	Printed Name
s/ Judith Hepburn	Judith Hepburn
Signature	Printed Name
Signature	Printed Name
s/ Kathy Cade	Kathy Cade
Signature	Printed Name
s/ Leigh Gilligan	Leigh Gilligan
Signature	Printed Name
☐ by hand delivery on	by certified mail, return receipt
	requested, on 6/9/23
Date	Date Corrector mailed.



Massachusetts Department of Environmental Protection
Bureau of Resource Protection - Wetlands
WPA Form 5 - Order of Conditions
Massachusetts Wetlands Protection Act M.G.L. c. 131, §40

Provided by MassDEP: 239-952

MassDEP File #

eDEP Transaction #
Newton
City/Town

# F. Appeals

The applicant, the owner, any person aggrieved by this Order, any owner of land abutting the land subject to this Order, or any ten residents of the city or town in which such land is located, are hereby notified of their right to request the appropriate MassDEP Regional Office to issue a Superseding Order of Conditions. The request must be made by certified mail or hand delivery to the Department, with the appropriate filing fee and a completed Request for Departmental Action Fee Transmittal Form, as provided in 310 CMR 10.03(7) within ten business days from the date of issuance of this Order. A copy of the request shall at the same time be sent by certified mail or hand delivery to the Conservation Commission and to the applicant, if he/she is not the appellant.

Any appellants seeking to appeal the Department's Superseding Order associated with this appeal will be required to demonstrate prior participation in the review of this project. Previous participation in the permit proceeding means the submission of written information to the Conservation Commission prior to the close of the public hearing, requesting a Superseding Order, or providing written information to the Department prior to issuance of a Superseding Order.

The request shall state clearly and concisely the objections to the Order which is being appealed and how the Order does not contribute to the protection of the interests identified in the Massachusetts Wetlands Protection Act (M.G.L. c. 131, § 40), and is inconsistent with the wetlands regulations (310 CMR 10.00). To the extent that the Order is based on a municipal ordinance or bylaw, and not on the Massachusetts Wetlands Protection Act or regulations, the Department has no appellate jurisdiction.

wpaform5.doc - rev 5/18/2020 Page 12 of 13



# WPA Form 5 – Order of Conditions

Massachusetts Wetlands Protection Act M.G.L. c. 131, §40

Provided by MassDEP: 239-952
MassDEP File #

eDEP Transaction #
Newton
City/Town

# G. Recording Information

Prior to commencement of work, this Order of Conditions must be recorded in the Registry of Deeds or the Land Court for the district in which the land is located, within the chain of title of the affected property. In the case of recorded land, the Final Order shall also be noted in the Registry's Grantor Index under the name of the owner of the land subject to the Order. In the case of registered land, this Order shall also be noted on the Land Court Certificate of Title of the owner of the land subject to the Order of Conditions. The recording information on this page shall be submitted to the Conservation Commission listed below.

NEWTON			
Conservation Commission  Detach on dotted line, have stamped by	the Registry of Deeds and sub	mit to the Cons	ervation
0			
To:			
Conservation Commission			
Please be advised that the Order of Co	nditions for the Project at:		
Project Location	MassDEP File Number	er	
Has been recorded at the Registry of D	eeds of:		
County	Book	Page	
for: Property Owner			
and has been noted in the chain of title	of the affected property in:		
Book	Page		
In accordance with the Order of Conditi	ons issued on:		
Date			
If recorded land, the instrument number	r identifying this transaction is:		
Instrument Number			
If registered land, the document number	er identifying this transaction is	:	
Trogistorea laria, the accament name	, action, and an action action		
Document Number			
<u> </u>		<u>kantaan</u>	
Signature of Applicant			



Important:

When filling out forms on the computer, use only the tab key to move your cursor - do not use the return key.

# Massachusetts Department of Environmental Protection

Bureau of Resource Protection - Wetlands

A. Request Information

1. Location of Project

# Request for Departmental Action Fee **Transmittal Form**

Massachusetts Wetlands Protection Act M.G.L. c. 131, §40

#### DEP File Number:

Provided by DEP

2.

b. City/Town, Zip	
d. Fee amount	
propriate, name the citizen group's repres	sentative):
State	Zip Code
Fax Number (if a	nnlicable)
	d. Fee amount propriate, name the citizen group's repres

3. Non-Significance (Form 6)):

Zip Code
(if applicable)

# **B.** Instructions

1. When the Departmental action request is for (check one): Superseding Order of Conditions - Fee: \$120.00 (single family house projects) or \$245 (all other projects) ☐ Superseding Determination of Applicability – Fee: \$120 Superseding Order of Resource Area Delineation – Fee: \$120



DEP File Number:

# Request for Departmental Action Fee Transmittal Form

Provided by DEP

Massachusetts Wetlands Protection Act M.G.L. c. 131, §40

B. Instructions (cont.)

Send this form and check or money order, payable to the Commonwealth of Massachusetts, to:

Department of Environmental Protection Box 4062 Boston, MA 02211

- 2. On a separate sheet attached to this form, state clearly and concisely the objections to the Determination or Order which is being appealed. To the extent that the Determination or Order is based on a municipal bylaw, and not on the Massachusetts Wetlands Protection Act or regulations, the Department has no appellate jurisdiction.
- Send a copy of this form and a copy of the check or money order with the Request for a
  Superseding Determination or Order by certified mail or hand delivery to the appropriate DEP
  Regional Office (see <a href="https://www.mass.gov/service-details/massdep-regional-offices-by-community">https://www.mass.gov/service-details/massdep-regional-offices-by-community</a>).
- 4. A copy of the request shall at the same time be sent by certified mail or hand delivery to the Conservation Commission and to the applicant, if he/she is not the appellant.

# Riverfront Enhancement Planting Plan

for 1 Kingswood Road Newton, MA 02466

# DATE:

March 28, 2023 Revised April 4, 2023, May 15, 2023

#### **ADDRESSED TO:**

Newton City Hall Newton Conservation Commission 1000 Commonwealth Ave Newton Centre MA 02459

#### PREPARED BY:

Goddard Consulting LLC 291 Main Street, Suite 8 Northborough, MA 01532

#### PREPARED FOR:

Larry Smith 70 Kingswood Road Newton, MA 02466

# I. RIVERFRONT ENHANCEMENT AREA

#### A. EXISTING CONDITIONS:

A perennial river (Charles River) is located at the rear of the property on (70 Kingswood Road). The locus site consists of an existing single-family house with associated asphalt driveway, walkway, two porches, garage, patio, and maintained lawn. The mitigation planting is proposed in the back yard of the existing single-family home. The area proposed to be enhanced is currently a maintained landscaped bed containing a non-native yew bush and non-native day lilies and a portion of lawn. This plan proposes to enhance the Riverfront Area by planting 2 native trees, 5 native shrubs and 60 herbaceous plugs that will enhance the general Riverfront Area and wildlife habitat, especially pollinator habitat.

#### **B. GENERAL INSTALLATION PROCEDURES:**

<u>Supervision</u>: All work within the enhancement area shall be supervised by a qualified wetland scientist. The supervisor shall submit monitoring reports to the Conservation Commission as described below. Reports shall contain details of all work performed and photographs of completed conditions.

**Timing:** The installation of the plantings should be accomplished during the spring or fall growing seasons (between April 16 and May 31 or between September 16 and October 30).

# Step 3: Planting

Plantings will be installed according to the plan. Precise citing of plants may be determined by the wetland scientist or landscaper in the field prior to installation. All plantings (reference the planting list in section C) shall be distributed randomly throughout the area; trees spaced at 10' on center and shrubs spaced at 6' on center. All plantings will be removed from burlap sacks, wire cages and plastic containers prior to planting. Each plant will have it roots loosened prior to planting to encourage root growth away from the planting bulb. Plants will be adequately watered immediately following planting.

## **Step 4: Enhancement Monitoring**

- a. **Seasonal monitoring reports** shall be prepared for the enhancement area by a qualified wetland scientist for a period of 2 additional years after installation or every year until a COC is issued by the Newton Conservation Commission. This monitoring program will consist of early summer and early fall inspections and will include photographs and details about the vitality of the enhancement area. Monitoring reports shall be submitted to the Commission by November 15th of each year. Monitoring reports shall describe, using narratives, plans, and color photographs, the physical characteristics of the enhancement area with respect to stability, survival of vegetation and plant mortality, aerial extent and distribution, species diversity and vertical stratification (i.e. herb, shrub and tree layers).
- b. At least 75% of the surface area of the enhancement area shall be re-established with indigenous plant species within two growing seasons. If the enhancement area does not meet the 75% re-vegetation requirement by the end of the second growing season after installation, the applicant shall submit a remediation plan to the Commission for approval that will achieve enhancement goals, under the supervision of a Wetland Specialist. This plan must include an analysis of why the areas have not successfully re-vegetated and how the applicant intends to resolve the problem.

#### C. PLANTING LIST:

Possible Plantings for Enhancement Area (414 s.f.)

Common Name	Scientific Name	Number	Size
Trees (5)*			
Yellow Birch	Betula alleghaniensis	1	1-2 in. caliper
Red Cedar	Juniperus virginiana	1	1-2 in. caliper
Black Cherry	Prunus serotina	1	1-2 in. caliper
Eastern Redbud	Cercis canadensis	1	1-2 in. caliper
Mulberry	Morus rubus	1	1-2 in. caliper
Shrubs (5)*	•	·	
Maple Leaf Viburnum	Viburnum acerfolium	3	1 or 2 gal. pots
Highbush Blueberry	Vaccinium corymbosum	2	1 or 2 gal. pots
Ground Cover (60)*		·	
Bloodroot	Sanguinaria canadensis	10	2-3" plug
Bearberry	Arctostaphylos uva-ursi	10	2-3" plug
Native Ferns (variety)**	(Variety)	10	2-3" plug
Pennsylvania Sedge	Carex pensylvanica	10	2-3" plug
Butterfly Milkweed	Ascelpias tuberosa	10	2-3" plug
Spring Beauty	Claytonia virginica	10	2-3" plug

<sup>\*</sup>Quantity and selection of each species dependent on nursery availability.

#### D. CONCLUSIONS

This mitigation will enhance the Riverfront Area over current conditions and will improve the functions and values of the Riverfront Area. All local, state and federal statutory interests and performance standards have been protected and will be met by the project, as described above.

Sincerely,

Goddard Consulting, LLC

Zoe Krouner Wetland Scientist

<sup>\*\*</sup> A variety of native ferns can be used: Marginal wood fern, hay-scented fern, ostrich fern, Christmas fern, or maidenhair fern.

Attachment B

Possible Plantings for Enhan					
			0:	] lanand	
Common Name	Scientific Name	Number	Size	Legend	
Trees (5)*				Planting	Area - 414 sq ft
Yellow Birch	Betula alleghaniensis	1	1-2 in. caliper		
Red Cedar	Juniperus virginiana	1	1-2 in. caliper	Bounds	
Black Cherry	Prunus serotina	1	1-2 in. caliper	Eastern F	Red Cedar
Eastern Redbud	Cercis canadensis	1	1-2 in. caliper		
Mulberry	Morus rubus	1	1-2 in. caliper	Yellow Bi	rch
Shrubs ( <u>5)*</u>				Black Ch	erry
Maple Leaf Viburnum	Viburnum acerfolium	3	1 or 2 gal. pots		•
Highbush Blueberry	Vaccinium corymbosum	2	1 or 2 gal. pots	Eastern F	Reabua
Ground Cover (60)*		T	T	Mulberry	
Bloodroot	Sanguinaria canadensis	10	2-3" plug		
Bearberry	Arctostaphylos uva-ursi	10	2-3" plug	Highbush	n Blueberry
Native Ferns (variety)**	(Variety)	10	2-3" plug	Maplelea	f Viburnum
Pennsylvania Sedge	Carex pensylvanica	10	2-3" plug		
Butterfly Milkweed	Ascelpias tuberosa	10	2-3" plug	Native Fe	erns
Spring Beauty	Claytonia virginica	10	2-3" plug	Butterfly	Milkweed
Quantity and selection of each spec			. 1 6 61 .		
* A variety of native ferns can be u	sed: Marginal wood fern, ha	ay-scented fern, ost	nch fern, Christmas	Pennsylv	ania Sedge
ern, or maidenhair fern.		Q= ,		Bearberr	У
/ / /	/ /	51			
	/ / &	51		Bloodroo	τ
8 / / /	/ 0	1		Spring Be	eautv
1 1 /	1 2	185	}	¥	
1 3 /	1 %	/437	No.	2,000 V	M.
1 / 3 /	0,	\	1 6	S X	
1 1 1	8	· ·	1/8	8 N	
50	7			/ \/\	
				$\chi_{\prime}$	
			A A	\(\sigma_{\infty}\)	
	0000		1	E Q A	•
V / / / / / / / / / / / / / / / / / / /	700		1.51	X 27 3	
11/1/100			//2 ~	1 0000	
1 / 20			Z Z Z	-255>	0
		A	1 × ×	0100	0,
		Made		4.0	1000
		1	1		2 11
7		. 277	CIAN A		AFTE A
	O O	VA A	S. S. A.		** ***
	000	W.	S. S. BOOK		***************************************
			5 62 -		
			62		
		i,	62		
		i,	62 - 10		
	S65:15:EE		62 - 10		
	S65·15·27.	i v	62-101		
	S65:15:27"E		62-101		
	S65:15:27"E 148		62-101	6 1	
	S65:15:27"E 148.	iv.	62-107	3 8 65 66	
	S65:15:27" 148.	· · · · · · · · · · · · · · · · · · ·	62-101	6 1	
	S65·15·27" E 148.		62 - 107	6 1	
	S65.15.27.E 148.		62 - 107	6 1	
N	S65:15:27"E 148.		62 - 107	6 1	WALK
N	S65.15.27.E 148.		62 - 107	6 1	<b>1</b> - '
N E	S65:15:27"E 148.		62 - 107	6 1	<b>1</b> - '
N E	S65:15:27"E 148.		62 - 107	6 1	<b>1</b> - 1
E			62 - 107	6 1	<b>1</b> - '
E GC Job Num	aber:				WALK
E S	aber:				<b>1</b> - '
Date: 5/15/2023 GC Job Num	nber: Riv	verfront A	rea		WALK 10
Date: 5/15/2023 GC Job Num 207-103	nber: Riv	verfront A	rea	0 5	WALK 10
Date: 5/15/2023 GC Job Num	nber: Riv		rea		WALK 10 Feet
Date: 5/15/2023 GC Job Num 207-103	Riv	verfront And Inting Planting	rea n	0 5 1 in = 10 ft	WALR  10 Feet  Figure 1
Date: 5/15/2023 GC Job Num 207-103	Riv Pl	verfront A	ea n	0 5	WALR  10 Feet  Figure 1



# City of Newton, Massachusetts

Department of Planning and Development 1000 Commonwealth Avenue Newton, MA 02459

# Attachment C

Telephone
(617) 796-1120
Telefax
(617) 796-1142
TDD/TTY
(617) 796-1089
www.newtonma.gov

Barney S. Heath Director

#### **Newton Historical Commission Demolition Review Decision**

Date:         May 31, 2023         Application # HRA-23-46	
Address of structure: 70 KINGSWOOD RD	
Type of building: House If partial demolition, feature to be demolished is <u>Attached garage</u>	
The building or structure is:  in a National Register historic district or in a historic district eligible for listing individually listed on the National Register or individually eligible for listing.  importantly associated with historic person(s), events, or architectural or sociated with historic period, style, architect, builder, or continuous in a local historic district not visible from a public way	
isNOT HISTORICALLY SIGNIFICANT as defined by the Newton Demolition Delay of Demolition is not delayed and no further review is required.  isXHISTORICALLY SIGNIFICANT as defined by the Newton Demolition Delay Ordinal	
The Newton Historical Commission staff:	
APPROVES the proposed project based upon materials submitted see below for con Demolition is not delayed, further staff review may be required.	ditions (if any).
X DOES NOT APPROVE and the project requires Newton Historical Commission review on this date May 3, 2023 (See below).	Conditions:
The Newton Historical Commission finds the building or structure:	
isNOT PREFERABLY PRESERVED  Demolition is not delayed and no further review is required.	Owner of Record: Larry Smith
is X PREFERABLY PRESERVED – (SEE BELOW).	
Delay of Demolition:is in effect untilXhas been waived - see conditions	Please Note: if demolition does not occur within two years of the date of expiration of the demolition delay, the demolition will require a resubmittal to the Historical Commission for review and may result in another demolition delay.
Determination made by:  **Mollie Studenting**  Mollie Hutchings, Chief Preservation Planner	

Preserving the Past Planning for the Future

1 of 2

Firefox

#### Attachment C



# City of Newton, Massachusetts

Department of Planning and Development 1000 Commonwealth Avenue Newton, MA 02459 Telephone (617) 796-1120 Telefax (617) 796-1142 TDD/TTY (617) 796-1089 www.newtonma.gov

Barney S. Heath Director

#### **RECORD OF ACTION**

**DATE: May 31, 2023** 

SUBJECT: 70 KINGSWOOD RD

At a scheduled meeting and public hearing on May 3, 2023, the Newton Historical Commission, by vote of 4 to 0 RESOLVED to:

Find the property preferably preserved.

Voting in the Affirmative:
Nancy Grissom
Harvey Schorr
Anne Marie Stein
Scott Friedman, Alternate
Doug Cornelius, Chair

<u>Voting in the Negative:</u> <u>Abstained:</u> <u>Recused:</u>

At a scheduled meeting and public hearing on May 25, 2023, the Newton Historical Commission, by vote of 5 to 0 RESOLVED to:

Approve the addition, with flexibility for changing the windows on the rear facade.

<u>Voting in the Affirmative:</u> <u>Voting in the Negative:</u> <u>Abstained:</u> <u>Recused:</u>

<u>Title Reference:</u> Owner of Property: Larry Smith

<u>Deed recorded at:</u> Middlesex County Registry of Deeds

Book/Page Date

Mollie Hutchings, Chief Preservation Planner

Mellie Stutching

Newton Historical Commission 1000 Commonwealth Avenue, Newton, Massachusetts 02459 Email: mhutchings@newtonma.gov www.newtonma.gov

2 of 2 6/9/2023, 11:05 AM

#### CITY OF NEWTON

#### IN CITY COUNCIL

#### ORDERED:

That the City Council, finding that the public convenience and welfare will be substantially served by its action, that the use of the site will be in harmony with the conditions, safeguards and limitations set forth in the Zoning Ordinance, and that said action will be without substantial detriment to the public good, and without substantially derogating from the intent or purpose of the Zoning Ordinance, grants approval of the following SPECIAL PERMIT/SITE PLAN APPROVAL to allow a second parking stall within the front setback as recommended by the Land Use Committee for the reasons given by the Committee, through its Chairman, Councilor Richard Lipof:

- 1. The site is an appropriate location for the proposed second parking stall within the front setback because it allows for an addition to the side of the dwelling and the location of both the addition and parking will minimize disturbance of the sensitive riverfront area on the lot. (§7.3.3.C.1)
- 2. The additional parking stall within the front setback will not adversely affect the neighborhood because the parking stalls will minimize the amount of impervious paving added for the parking. (§7.3.3.C.2)
- 3. There will be no nuisance or serious hazard to vehicles or pedestrians because the curb cut will provide adequate sightlines. (§7.3.3.C.3)
- 4. Access to the site over streets is appropriate for the types and numbers of vehicles involved. (§7.3.3.C.4)
- 5. Literal compliance with the dimensional parking requirements is impracticable because the site is constrained by a steep slope and protected riverfront area that prevents construction of a parking stall elsewhere on the site. (§5.1.13)

PETITION NUMBER: #310-23

PETITIONER: Larry Smith

LOCATION: 70 Kingswood Road, Ward 4, Auburndale, on land known

as Section 41 Block 27 Lot 19, containing approximately

10,528 sq. ft. of land

OWNER: Larry Smith

ADDRESS OF OWNER: 70 Kingswood Road

Newton, MA 02466

TO BE USED FOR: Driveway

RELIEF GRANTED: Special Permit per §5.1.7.A, §5.1.13, and §7.3.3 to allow

parking within the front setback

ZONING: Single Residence 3 District

Approved, subject to the following conditions:

- 1. All buildings, parking areas, driveways, walkways, landscaping and other site features associated with this special permit/site plan approval shall be located and constructed consistent with:
  - a. Site plan prepared by Everett M. Brooks Co., signed and stamped by Bruce Bradford, Professional Land Surveyor, dated February 15, 2023.
- 2. No building permit (other than a demolition permit) and unless otherwise specified shall be issued by the City pursuant to this Special Permit/Site Plan Approval unless all applicable terms and conditions have been complied with and the Petitioner has:
  - a. Recorded a certified copy of this Special Permit/Site Plan Approval at the Middlesex South Registry of Deeds and filed proof of such recording with the City Clerk and submitted a copy with the building permit application.
  - b. Obtained a written statement/sign off from the Planning Department that confirms the Building Permit plans are consistent with plans approved in Condition #1 including all dimensional requirements.
- 3. No certificate of occupancy (temporary or final) shall be issued by the City pursuant to this Special Permit/Site Plan Approval unless all applicable terms and conditions have been complied with for the portion of the project for which occupancy is requested and the Petitioner has:
  - a. Filed with the building permit record statements by a registered architect (or professional engineer) and a professional land surveyor (or professional engineer) certifying compliance with Condition #1, including the as built FAR.
  - b. Submitted final as-built survey plans in digital format, stamped and signed by a professional land surveyor or professional engineer, as applicable.