

Public Safety & Transportation Committee Agenda

City of Newton In City Council

Wednesday, January 8, 2020

Following the Committee of the Whole Room 205

Items Scheduled for Discussion:

Chairs Note: The Committee will discuss the scheduling and priorities for the 2020-2021 term.

#53-20 Requesting an amendment to Senior citizen sticker parking ordinance

JAYNE COLINO, DIRECTOR, DEPARTMENT OF SENIOR SERVICES, AND DAVID KOSES, TRANSPORTATION COORDINATOR requesting an amendment to **Chapter 19, Section 198 - Senior citizen sticker parking** to allow the possibility for vehicles displaying a valid senior citizen's parking sticker to continue to park on Highland Avenue, between Lowell Avenue and Bram Way, thereby freeing up parking spaces within the Austin Street parking lot for other vehicles.

#54-20 Annual Report of the work of the Traffic Council 2019

<u>DAVID KOSES, TRAFFIC COUNCIL CHAIR</u> providing the Annual Report of the work of the Traffic Council for 2019.


All other items before the Committee will be held without discussion.

Respectfully submitted,

Jacob D. Auchincloss, Chair

The location of this meeting is accessible and reasonable accommodations will be provided to persons with disabilities who require assistance. If you need a reasonable accommodation, please contact the city of Newton's ADA Coordinator, Jini Fairley, at least two business days in advance of the meeting: jfairley@newtonma.gov or (617) 796-1253. The city's TTY/TDD direct line is: 617-796-1089. For the Telecommunications Relay Service (TRS), please dial 711.

City of Newton



DEPARTMENT OF PUBLIC WORKS

TRANSPORTATION DIVISION 110 Crafts Street Newton, MA 02460

DATE: January 3, 2020

TO: Members of the Public Safety and Transportation Committee

FROM: Jason Sobel, P.E., PTOE, Director, DPW Transportation Division

David Koses, Transportation Coordinator

RE #53-20 - Amendment to the Senior Citizen Sticker Parking Ordinance

CC: Jayne Colino, Director, Senior Services

MEMORANDUM

Sec. 19-198 of the Revised Ordinances of the City of Newton currently states the following:

Senior citizen sticker parking. (a) <u>Metered parking in municipal lots</u> shall be free to senior citizens who procure a sticker from the department of senior services and display the same on their motor vehicle; provided, however, that the time limit restriction at that particular metered location shall be obeyed. Newton senior citizens shall each be entitled to one such sticker annually for motor vehicles registered in Newton to them. Stickers shall be issued at a charge of one dollar annually by the department of senior services under such rules and regulations as the director of senior services shall promulgate with the approval of the city council. (b) For the purposes of this section, "senior citizen" shall mean any person sixty-five (65) years of age or older.

Staff suggests the following revision to the first sentence of the ordinance:

(a) Parking on Highland Avenue between Lowell Avenue and Bram Way and parking at metered parking spaces located within municipal parking lots with a one, two, or three-hour parking limit shall be free and available to senior citizens who procure a sticker from the department of senior services and display the same on their motor vehicle; provided, however, that the time limit restriction at that particular metered location shall be obeyed Newton senior citizens shall each be entitled to one such sticker annually for motor vehicles registered in Newton to them. Stickers shall be issued at a charge of one dollar annually by the department of senior services under such rules and regulations as the director of senior services shall promulgate with the approval of the city council. (b) For the purposes of this section, "senior citizen" shall mean any person sixty-five (65) years of age or older.

This revision is being requested so that Traffic Council will have the option at an upcoming meeting to continue to allow visitors to the Senior Center to park along Highland Avenue, as they have during the reconstruction of the Austin Street Municipal Parking Lot.

The following bullets describe some of the potential benefits associated with this change:

- Vehicles displaying a senior citizens parking sticker would have the option to continue to park along Highland Avenue, which for some seniors is more conveniently located to the Senior Center than the Austin Street Parking Lot.
- Seniors visiting the Senior Center would be able to park on Highland Avenue for longer than the current three-hour time limit historically available within the Austin Street Parking Lot, without the need to move their vehicle before the time expires. This is especially important to volunteers, who currently sometimes receive an overtime parking ticket while working at the Senior Center in excess of three hours.
- Paid parking spaces located within the Austin Street Parking Lot would be less likely to be occupied by vehicles displaying senior stickers, and the overall supply of parking spaces available to the general public would increase.
- It is envisioned that Highland Avenue could be woven into the Newtonville Neighborhood Parking District. The current District is shown in Figure 1. The block of Highland Avenue between Lowell Avenue and Bram Way is not currently included in the Newtonville Neighborhood Parking District and has a one-hour parking limit (7am to 4pm, including Saturdays) in place. This section of Highland Avenue could potentially be added into the District and could be restricted entirely to vehicles displaying either a resident or a senior parking permit. This change would benefit residents of the street who would be entitled to a parking permit which would allow all-day parking on their street.
- The parking meters located on Highland Avenue between Bram Way and Walnut Street would not be changed, would remain metered parking spaces. The Senior Center staff could help to notify users of the Senior Center that Senior Parking Stickers are not valid in these on-street metered parking spaces.

One downside would be added complexity. Senior parking stickers would remain valid in offstreet metered parking lots, in one, two or three-hour spaces, with the *only* exception being the on-street parking spaces along the stretch of Highland Avenue between Lowell Avenue and Bram Way.

If this change were to create an unsafe or negative situation for motorists and/or residents of Highland Avenue, the parking regulations could be changed through the Newton Police Department and through the Traffic Council process. Of course, if a change were to occur to the location of the Senior Center, the parking regulations and characteristics of the Senior Parking Program would be changed, as appropriate.

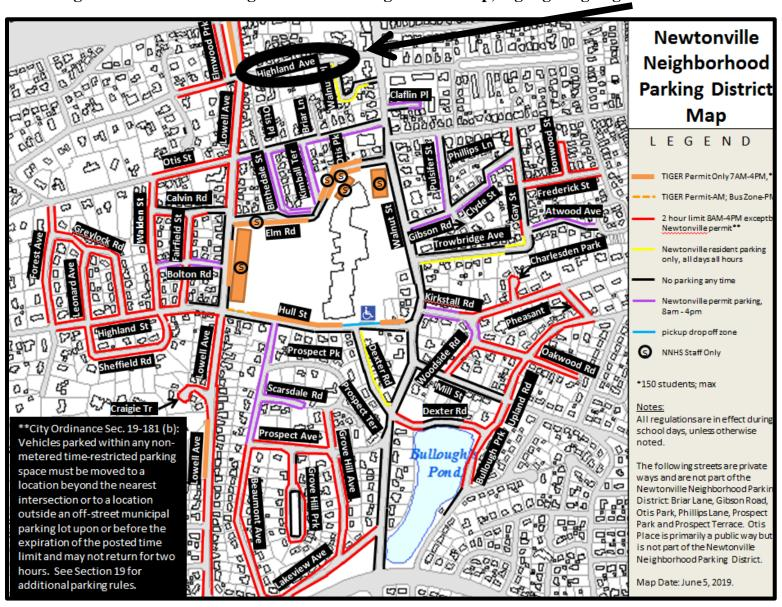



Figure 1: Newtonville Neighborhood Parking District Map, highlighting Highland Avenue

City of Newton



DEPARTMENT OF PUBLIC WORKS

TRANSPORTATION DIVISION 110 Crafts Street Newton, MA 02460

DATE: January 2, 2020

TO: Members of the Public Safety and Transportation Committee

FROM: David Koses, Transportation Coordinator

RE: #54-20 - Traffic Council Chair providing the Annual Report of the work of the

Traffic Council for 2019

MEMORANDUM

On December 3, 2007, the Board of Aldermen approved as amended, docket item #421-05, which authorized changes to the structure of the Traffic Council. At that time, the Committee requested an annual update of Traffic Council Actions. The attached information is provided to the Committee as requested. **No action is necessary.**

During 2019, Traffic Council held eleven evening meetings. As shown in Appendix A, during 2019 Traffic Council heard 100 items and took final action on 93 of them. A list of all items heard during 2019 is shown in Appendix B, including the seven items which are still being held (highlighted in bold). During 2019, zero items were submitted for appeal to the City Council, Traffic Council approved 75% of all items heard, took no action on 14%, and denied four items.

Two new parking districts were created in 2019. Phase 1 of the Newton Highlands Parking District was approved by Traffic Council in April 2019 and included Lincoln Street and portions of Bowdoin Street and Columbus Street. Phase 2 expanded the District to include all or part of 8 streets in Newton Highlands. Phase 1 of the Newton Corner Parking District was approved by Traffic Council in October 2019 and included Playstead Road, Ricker Road and Ricker Terrace. In addition, updates were made to the Newtonville, Auburndale and Horace Mann Neighborhood Parking Districts in 2019.

APPENDIX A: Summary of 2019 Traffic Council Actions

Traffic Council Meetings	Number	: 11
Distribution by Vote	Number	Pct
No Action Necessary	14	14%
Approved	73	73%
Approved as Amended	2	2%
Denied	4	4%
Heard in 2019, Held, and still being held at end of 2019	7	7%
Number of Unique Items Handled:	100	100%
Trials Undertaken in 2019	14	14%
Distribution of Items by Ward	Number	Pct
1	14	14%
2	18	18%
3	11	11%
4	6	6%
5	5	5%
6	23	23%
7	7	7%
8	7	7%
Multiple Wards	9	9%
Total Number of Items Heard:	100	100%
Appeals of Traffic Council Decisions	0*	0%
Backlog during 2019	# of Items	Date
Average	24	
Minimum Backlog	15	4.11.19
Maximum Backlog	34	12.19.19

^{*}The appeals deadline for the December 19, 2019 meeting is January 8, 2020

APPENDIX B: List of All Traffic Council Items Heard During 2019

Items currently being held are highlighted

		ntems current	I DOIL	5 110	la are mg	I				
				N		Approve				
				Α		as				
			Hold	N	Approve	Amended	Deny	Trial	Appeal	Ward
Date	#	Description	15	14	73	2	4	14	0	
1.24.	TC 49-	TRAFFIC BUREAU CAPTAIN PAUL ANASTASIA, DPW COMMISSIONER JAMES MCGONAGLE, PUBLIC BUILDINGS COMMISSIONER JOSHUA MORSE AND COUNCILOR NORTON, requesting a long-term and flexible trial to be followed by potential changes to the official Traffic and Parking Regulations (TPR) for East Side Parkway. These changes support the opening of the new Cabot School and include changes to various elements of the TPR such as the implementation of a blue zone and changes to parking								
19	18	regulations.	X					X		2
1.24. 19	TC 48- 18	TRAFFIC BUREAU CAPTAIN PAUL ANASTASIA, DPW COMMISSIONER JAMES MCGONAGLE, PUBLIC BUILDINGS COMMISSIONER JOSHUA MORSE AND COUNCILOR NORTON, requesting a long-term and flexible trial to be followed by potential changes to the official Traffic and Parking Regulations (TPR) for Parkview Avenue. These changes support the opening of the new Cabot School and include changes to various elements of the TPR such as closing the connection to Cabot Street, removal of the old blue zone and stop sign, and changes to parking regulations, access, and circulation.	X					X		2
1.24. 19	TC 47- 18	TRAFFIC BUREAU CAPTAIN PAUL ANASTASIA, DPW COMMISSIONER JAMES MCGONAGLE, PUBLIC BUILDINGS COMMISSIONER JOSHUA MORSE AND COUNCILOR NORTON, requesting a long-term and flexible trial to be followed by potential changes to the official Traffic and Parking Regulations (TPR) for Bridges Avenue. These changes support the opening of the new Cabot School and include changes to various elements of the TPR such as parking regulations and direction of travel.	X					X		2

		I		NI		Approvo				
				N A		Approve as				
			Hold	N	Approve	Amended	Deny	Trial	Appeal	Ward
Date	,,	Beautition	45	1	70	_				
Date	#	Description TRAFFIC BUREAU CAPTAIN PAUL	15	4	73	2	4	14	0	
		ANASTASIA, DPW								
		COMMISSIONER JAMES								
		MCGONAGLE, PUBLIC BUILDINGS								
		COMMISSIONER JOSHUA MORSE								
		AND COUNCILOR NORTON,								
		requesting a long-term and flexible								
		trial to be followed by potential changes to the official Traffic and								
		Parking Regulations (TPR) for								
		Norwood Avenue. These changes								
		support the opening of the new								
		Cabot School and include changes								
101	TC	to various elements of the TPR								
1.24.	46- 18	such as parking regulations, access, and direction of travel	v					v		2
19	10	CAPTAIN ANASTASIA, requesting	<i>X</i>					<i>X</i>		
	тс	to add a No Right Turn on Red sign								
1.24.	79-	on Walnut Street, northbound, onto								
19	18	Watertown Street, Eastbound.			Χ					2
		DAVID KOSES, TRANSPORTATION								
		COORDINATOR, requesting to								
4 24	TC	replace the taxi zone on Langley Road in Newton Centre with 2-hour								
1.24. 19	2- 19	parking meter zone.			Х					6
13	13	CAPTAIN ANASTASIA, requesting								-
		to change the parking regulations								
		on the section of Otis Street in								
		front of the St. John's Episcopal								
		Church, and on Lowell Avenue								
1.24.	TC 1-	between Otis Street and Calvin Road, to better accommodate staff								
1.24.	19	parking.			Х					2
	· •	DAVID KOSES, TRANSPORTATION	 							
		COORDINATOR, requesting to								
		remove the following entry from								
		the TPR: Adams Street, one-way								
		street from Watertown Street to								
		Silver Lake Avenue, between the hours of 4:00 - 6:00 PM. Note that								
		this item will not make any								
	TC	changes in the field and will								
1.24.	91-	correct an inconsistency in the								
19	18	TPR.			Х					1
		DAVID KOSES, TRANSPORTATION								
		COORDINATOR, requesting to remove the following entry from								
		the TPR: Austin Street, one-way								
		street from Lowell Avenue to								
		Walnut Street. Note that this item								
	TC	will not make any changes in the								
1.24.	90-	field and will correct an			_					
19	18	inconsistency in the TPR.			Х	<u> </u>				2

N Approve as			
A A A A A A A A A A A A A A A A A A A			
Hold N Approve Amended Deny	Trial	Appeal	Ward
Date # Description 15 4 73 2 4	14	0	
DAVID KOSES, TRANSPORTATION			
COORDINATOR, requesting to			
remove the following entry from			
the TPR: Bowers Street, one-way			
street from Newtonville Avenue to			
Harvard Street. Note that this item			
TC will not make any changes in the			
1.24. 89- field and will correct an			
19 18 inconsistency in the TPR.			2
DAVID KOSES, TRANSPORTATION			
COORDINATOR, requesting to			
remove the following entry from			
the TPR: Braeland Avenue, one-			
way from Langley Road to Cypress			
Street. This item will not make any			
changes in the field and corrects			
an inconsistency in the TPR. Note			
that this item will not make any			
TC changes in the field and will			
1.24. 88- correct an inconsistency in the			
19 18 TPR. X			6
DAVID KOSES, TRANSPORTATION			
COORDINATOR, requesting to			
remove the following entry from			
the TPR: Deforest Road, one-way			
street from Crehore Drive to Grove			
Street. Note that this item will not			
TC make any changes in the field and			
1.24. 87- will correct an inconsistency in the			
19 18 TPR.			4
DAVID KOSES, TRANSPORTATION			
COORDINATOR, requesting to			
remove the following entry from			
the TPR: Middlesex Road, one-way			
street from Brookline Line to			
Devon Road. Note that this item	1		
TC will not make any changes in the			
1.24. 86- field and will correct an			
19 18 inconsistency in the TPR.			7
DAVID KOSES, TRANSPORTATION	1		
COORDINATOR, requesting to			
remove the following entry from			
the TPR: Putnam Street, one-way	1		
from Hunter Street northerly to			
Washington Street. Note that this			
TC item will not make any changes in	1		
1.24. 85- the field and will correct an			
19 18 inconsistency in the TPR.			3

	1	T					1	1	ı	
				N		Approve				
			Hold	A N	Annrovo	as Amended	Deny	Trial	Annool	Ward
			поіц	1	Approve	Amended	Deny	IIIai	Appeal	vvaru
Date	#	Description	15	4	73	2	4	14	0	
Date	π	DAVID KOSES, TRANSPORTATION	13	7	73				0	
		COORDINATOR, requesting to								
		remove the following entry from								
		the TPR: Right turn only from								
		Lowell Avenue, westbound, onto								
		Walnut Street. Note that this item								
	TC	will not make any changes in the								
1.24.	84-	field and will correct an								
19	18	inconsistency in the TPR.			X					2
		DAVID KOSES, TRANSPORTATION								
		COORDINATOR, requesting to								
		remove the following entry from								
		the TPR: No Left Turn from Perkins								
		Street onto Washington Street in								
	тс	TPR. Note that this item will not make any changes in the field and								
1.24.	83-	will correct an inconsistency in the								
19	18	TPR.			Х					3
13	10	DAVID KOSES, TRANSPORTATION								
		COORDINATOR, requesting to								
		remove the following entry from								
		the TPR: No left turn from Putnam								
		Street onto Winthrop Street. Note								
		that this item will not make any								
	TC	changes in the field and will								
1.24.	82-	correct an inconsistency in the								
19	18	TPR.			Х					3
		DAVID KOSES, TRANSPORTATION								
		COORDINATOR, requesting								
		discussion and potential action to								
4 24	TC	relocate parking along East Side								1
1.24. 19	38- 17	Parkway from the east (residential)		x						and
19	17	side to the west (park) side. ALD. JOHNSON, LINSKY &		^						
		ALBRIGHT, on behalf of Cabot								
		Street residents, requesting the								
		installation of a raised crosswalk in								
		the Cabot Street corridor, between								
		the intersections of Cabot Street								
		and Parkview Avenue and Cabot								
		Street and East Side Parkway in								
	TC	conjunction with item TC28-12								
1.24.	67-	previously discussed on May 30,								
19	14	2013		X						2
		LAUREN THILL, 12 Kingsbury								
		Road, requesting two-hour limit,								
		Saturdays included, 7:00 a.m. to								
	тс	10:00 p.m., both sides, from Hammond Street to Suffolk Road to								
2.28.	21-	deter student and commuter								
19	18	parking.			Х					7
		h~	<u> </u>	ь		<u> </u>	<u> </u>	<u> </u>	<u> </u>	•

				N		Approve				
				A		as				
			Hold	N	Approve	Amended	Deny	Trial	Appeal	Ward
				1						
Date	#	Description	15	4	73	2	4	14	0	
		DOUGLAS JONES, 81 Waban								
		Avenue, requesting consideration								
		of parking restrictions on the northern branch of Waban Avenue								
		from #81 to #119 Waban Avenue								
		between Manitoba Road and								
		Crofton Road. a) No parking, 9:00								
		a.m. to 5:00 p.m., Monday through								
		Friday, on the northern side								
		(residential side) of the northern								
		branch of Waban Avenue. b) Two-								
		hour parking restriction, 9:00 a.m. to 5:00 p.m., Monday through								
		Friday, southern side (reservation								
	тс	side) of the northern branch of								
2.28.	41-	Waban Avenue to deter commuter								
19	18	congestion and enhance safety.					Х			5
		DIANE GERTEL, 176 Paulson Road,								
		requesting two-hour limit, 8:00 a.m.								
	TC	to 4:00 p.m., school days, east								
2.28.	54-	side, Paulson Road from Beacon								_
19	18	Street to Evelyn Road.					Х			5
		COUNCILORS DOWNS, NOEL AND RICE, requesting review and								
		changes to parking duration at the								
	тс	parking meters on Lincoln and								5, 6
2.28.	43-	Walnut streets in Newton								and
19	18	Highlands.			Х					8
2.28.										
19 &	TC	JOHN BLAKENEY, 11 Roberta								
12.19	57-	Road, requesting Resident Permit	.,							
.19	18	Parking Only on Roberta Road.	Х		Х			Х		4
		NEIL EPSTEIN, 44 Cheswick Road requesting to change the parking								
		requesting to change the parking regulations on Cheswick Road,								
	тс	potentially to include joining the								
2.28.	69-	Auburndale resident parking								
19	18	program.			Х					4
		JASON SOBEL, DIRECTOR								
		TRANSPORATION OPERATIONS,								
		requesting to modify the Traffic								
		and Parking Regulations (TPR)								
		Sec. TPR-145. Traffic-control signal								
		locations, part (a) Traffic control signals shall be placed at the								
		following locations, and part (b)								
		Pedestrian hybrid beacons shall be								
		placed at the following locations,								
		so as to replace the damaged								
		traffic signal on Lexington Street at								
		the Burr School, which is currently								
0.00	TC	listed in part (a) of TPR-145, with a								
2.28.	14-	pedestrian hybrid beacon at the		v						4
19	18	same location	<u> </u>	X					<u> </u>	4

Date # Description 15 4 73 2 4 14 0 Date # Description 15 4 73 2 4 14 0 David Roses, Transportation COORDINATOR, requesting to add No Right on Red restrictions into the TPR at the intersection of Church Street at Centre Street. Note that this item will not make any changes in the field and will correct an inconsistency in the TPR at the intersection of Church Street at Centre Street. Note that this item will not make any changes in the field and will correct an inconsistency in the TPR. 3.21. The Mark Association of Church Street and William Street Rose and Street					NI.		A				
Date # Description 15 4 73 2 4 14 0											
Date # Description				Hold		Approve		Denv	Trial	Appeal	Ward
DAVID KOSES, TRANSPORTATION COORDINATOR, requesting to add No Right on Red restrictions into the TPR at the intersection of Church Street at Centre Street. Note that this item will not make any changes in the field and will correct an inconsistency in the 19 19 19 TPR. 3.21. MARIA STEELE, 58 Playstead Rd, requesting a two-hour parking restriction 7:00 a.m. to 9:00 a.m., 19 18 Monday through Friday, north side AP Park, requesting an accessible parking space in front of 12 Sutcliffe Park. DR. THOMAS GROOME, 20 Tirrell Crescent, requesting on addition of stop signs at the intersection of DOrcar Road, Scotney Road and Tirrell Crescent to create a 4-way stop to address safety concerns DILIP MOOKHERJEE, 68 Haynes Road, requesting in plementation of a parking regulation along Haynes Road between Olde Field APD Haynes Road between Olde Field AND SCHWARTZ, requesting analysis of parking on Warren Street, Newton Centre, and possible changes to current parking regulations to make the street safer and easier for trash pick-up and emergency vehicles to narylase the street. COUNCILORS DANBERG, NOEL AND SCHWARTZ, requesting analysis of parking on Warren Street, Newton Centre, and possible changes to current parking regulations to make the street safer and easier for trash pick-up and emergency vehicles to narylase the street. COUNCILORS DANBERG, NOEL AND SCHWARTZ, requesting a parking regulations to make the street safer and easier for trash pick-up and emergency vehicles to narylase the street. COUNCILORS TOO a.m. to 4:00 p.m. Monday to Friddy only to deter commuter parking. 3) Woodcliff Road where it meets Rouse up to #120 Woodcliff Road. b) Oakdale Road from #147 to traffic signal located at the intersection of Nahanton Street intersect				11010	_	Терето					
COORDINATOR, requesting to add No Right on Red restrictions into the TPR at the intersection of Church Street at Centre Street. Note that this item will not make any changes in the field and will correct an inconsistency in the TPR. 2.21. 5- 3.21. 1- 3.21. 7- 3.21. 7- 3.21. 7- 3.21. 7- 3.21. 7- 3.21. 7- 3.21. 7- 3.21. 7- 3.21. 7- 3.21. 7- 3.21. 7- 3.21. 7- 3.21. 7- 3.21. 7- 3.21. 7- 3.21. 7- 3.21. 7- 3.21. 7- 3.21. 8- 3.2	Date	#		15	4	73	2	4	14	0	
No Right on Red restrictions into the TPR at the intersection of Church Street at Centre Street. Note that this item will not make any changes in the field and will correct an inconsistency in the TPR at the intersection of Church Street at Centre Street. Note that this item will not make any changes in the field and will correct an inconsistency in the TPR. 19 8 TC correct an inconsistency in the TPR. 19 8 TC make the TPR. 10.24 31- 19 18 Monday through Friday, north side											
the TFR at the intersection of Church Street at Centre Street. Note that this item will not make any changes in the field and will correct an inconsistency in the TR. 3.21. MARIA STEELE, 58 Playstead Rd, requesting a two-hour parking restriction 7:00 a.m. to 9:00 a.m., and the street of the str											
Church Street at Centre Street. Note that this item will not make any changes in the field and will correct an inconsistency in the field and will the street in the stree											
TC any changes in the field and will correct an inconsistency in the TPT. 3.21. MARIA STEELE, 58 Playstead Rd, requesting a two-hour parking restriction 7:00 a.m. to 3:00 a.m., and and any through Friday, north side											
TC any changes in the field and will 5 correct an inconsistency in the 19 TPR. X 11 TPR. X 12 TP											
19 19 TPR. X 1 13.21. MARIA STEELE, 58 Playstead Rd, requesting a two-hour parking restriction 7:00 a.m. to 9:00 a.m. to 4:00 p.m., Monday to Friday only to deter commuter parking. a) Woodcliff Road, which is 10 a.m. to 9:00 a.m. to 4:00 p.m., Monday to Friday only to deter commuter parking. a) Woodcliff Road where it meets TC Struck Beau from #14:00 a.m. to 4:00 p.m., Monday to Friday only to deter commuter parking. a) Woodcliff Road where it meets TC Route 9 up to #120 Woodcliff Road. 3:21. 8-15 b. Oakdale Road from #14:10 b. Oakdale		TC									
3.21. TC requesting a two-hour parking restriction 7:00 a.m. to 9:00 a.m., 19 18 Monday through Friday, north side AP AP Park, requesting an accessible parking space in front of 12 Sutcliffe Park, requesting the addition of stop signs at the intersection of Dorcar Road, Scotney Road and Tirrell Crescent, requesting the addition of stop signs at the intersection of Dorcar Road, Scotney Road and Tirrell Crescent to create a 4-way stop to address safety concerns X 8 DILIP MOOKHERJEE, 68 Haynes Road, requesting implementation of a parking regulation along Haynes Road between Olde Field Road and Adeline Road during school hours. 3.21. 80 Road and Adeline Road during school hours. COUNCILORS DANBERG, NOEL AND SCHWARTZ, requesting analysis of parking on Warren Street, Newton Centre, and possible changes to current parking regulations to make the street safer and easier for trash pick-up and emergency vehicles to navigate the street. COUNTILORS OA. 80 ROAD ROAD ROAD ROAD ROAD ROAD ROAD ROAD											
19 & TC requesting a two-hour parking restriction 7:00 a.m. to 9:00 a.m., 19 18 AP Park, requesting an accessible parking space in front of 12 parking space in		19				Х					1
10.24 31- restriction 7:00 a.m. to 9:00 a.m., 19 18 Monday through Friday, north side											
19 18 Monday through Friday, north side X X X X X X X X X											
3.21. 1- 19			· ·	Y	Y				Y		1
AP Park, requesting an accessible parking space in front of 12 butlefile Park. DR. THOMAS GROOME, 20 Tirrell Crescent, requesting the addition of stop signs at the intersection of Dorcar Road, Scotney Road and Tirrell Crescent to create a 4-way stop to address safety concerns DILIP MOOKHER, EE, 68 Haynes Road, requesting implementation of a parking regulation along Haynes Road between Olde Field Road and Adeline Road during school hours. COUNCLORS DANBERG, NOEL AND SCHWARTZ, requesting analysis of parking on Warren Street, Newton Centre, and possible changes to current parking regulations to make the street safer and easier for trash pick-up and emergency vehicles to navigate the street. COURTNEY GOLDWASSER, 151 Oakdale Road, requesting a parking restriction 7:00 a.m. to 4:00 p.m., Monday to Friday only to deter commuter parking. a) Woodcliff Road where it meets TC Route 9 up to #120 Woodcliff Road. 3.21. 81- b) Oakdale Road from # 147 to 19 18 #151. X DAVID KOSES, TRANSPORTATION COORDINATOR, requesting to update the TPR to include the full traffic signal located at the intersection of Nahanton Street and Winchester Street. This item	1.13	10			_						
3.21. 1- parking space in front of 12 19		AP	,								
DR. THOMAS GROOME, 20 Tirrell Crescent, requesting the addition of stop signs at the intersection of TC Dorcar Road, Scotney Road and Tirrell Crescent to create a 4-way 19 18 stop to address safety concerns X 8 DILIP MOOKHERJEE, 68 Haynes Road, requesting implementation of a parking regulation along TC Haynes Road between Olde Field Road and Adeline Road during School hours. X 8 COUNCILORS DANBERG, NOEL AND SCHWARTZ, requesting analysis of parking on Warren Street, Newton Centre, and possible changes to current parking regulations to make the street safer and easier for trash pick-up and emergency vehicles to navigate the street. X 6 COURTIVEY GOLDWASSER, 151 Oakdale Road, requesting a parking restriction 7:00 a.m. to 4:00 p.m., Monday to Friday only to deter commuter parking. a) Woodcliff Road where it meets TC Route 9 up to #120 Woodcliff Road. 3.21. 81- b) Oakdale Road from # 147 to 19 18 #151. X 6 DAVID KOSES, TRANSPORTATION COORDINATOR, requesting to update the TPR to include the full traffic signal located at the intersection of Nahanton Street 3.21. 8- and Winchester Street. This item	3.21.	1-									
Crescent, requesting the addition of stop signs at the intersection of Dorcar Road, Scotney Road and Tirrell Crescent to create a 4-way stop to address safety concerns X 8 DILIP MOOKHERJEE, 68 Haynes Road, requesting implementation of a parking regulation along Road and Adeline Road during school hours. X 8 COUNCILORS DANBERG, NOEL AND SCHWARTZ, requesting analysis of parking on Warren Street, Newton Centre, and possible changes to current parking regulations to make the street safer and easier for trash pick-up and emergency vehicles to navigate the street. X 6 COURTHY GOLDWASSER, 151 Oakdale Road, requesting a parking restriction 7:00 a.m. to 4:00 p.m., Monday to Friday only to deter commuter parking. a) Woodcliff Road where it meets Route 9 up to #120 Woodcliff Road. b) Dakdale Road from #147 to #151 DAVID KOSES, TRANSPORTATION COORDINATOR, requesting to update the TPR to include the full traffic signal located at the intersection of Nahanton Street and Winchester Street. This item	19	19						Х			8
of stop signs at the intersection of Dorcar Road, Scotney Road and 76- 176- 176- 176- 176- 176- 187- 187- 187- 187- 187- 187- 187- 187											
TC Dorcar Road, Scotney Road and Tirrell Crescent to create a 4-way stop to address safety concerns X											
3.21. 76- 19 18 stop to address safety concerns DILIP MOOKHERJEE, 68 Haynes Road, requesting implementation of a parking regulation along Haynes Road between Olde Field		TC									
19 18 stop to address safety concerns X DILIP MOOKHERJEE, 68 Haynes Road, requesting implementation of a parking regulation along Haynes Road between Olde Field Road and Adeline Road during school hours. COUNCILORS DANBERG, NOEL AND SCHWARTZ, requesting analysis of parking on Warren Street, Newton Centre, and possible changes to current parking regulations to make the street safer and easier for trash pick-up and emergency vehicles to navigate the street. COURTINEY GOLDWASSER, 151 Oakdale Road, requesting a parking restriction 7:00 a.m. to 4:00 p.m., Monday to Friday only to deter commuter parking. a) Woodcliff Road where it meets Route 9 up to #120 Woodcliff Road. BY SOUND AND SER, TRANSPORTATION COORDINATOR, requesting to update the TPR to include the full traffic signal located at the intersection of Nahanton Street and Winchester Street. This item	3 21										
DILIP MOOKHERJEE, 68 Haynes Road, requesting implementation of a parking regulation along Haynes Road between Olde Field Road and Adeline Road during school hours. COUNCILORS DANBERG, NOEL AND SCHWARTZ, requesting analysis of parking on Warren Street, Newton Centre, and possible changes to current parking regulations to make the street safer and easier for trash pick-up and emergency vehicles to 19 18 navigate the street. COURTNEY GOLDWASSER, 151 Oakdale Road, requesting a parking restriction 7:00 a.m. to 4:00 p.m., Monday to Friday only to deter commuter parking. a) Woodcliff Road where it meets Route 9 up to #120 Woodcliff Road. b) Oakdale Road from # 147 to 3.21. 81- 19 18 #151. X 6 DAVID KOSES, TRANSPORTATION COORDINATOR, requesting to update the TPR to include the full traffic signal located at the intersection of Nahanton Street and Winchester Street. This item						х					8
Road, requesting implementation of a parking regulation along Haynes Road between Olde Field Road and Adeline Road during School hours. COUNCILORS DANBERG, NOEL AND SCHWARTZ, requesting analysis of parking on Warren Street, Newton Centre, and possible changes to current parking regulations to make the street safer and easier for trash pick-up and emergency vehicles to navigate the street. COURTNEY GOLDWASSER, 151 Oakdale Road, requesting a parking restriction 7:00 a.m. to 4:00 p.m., Monday to Friday only to deter commuter parking. a) Woodcliff Road where it meets Route 9 up to #120 Woodcliff Road. Big. 181-181-181-181-181-181-181-181-181-181											
TC Haynes Road between Olde Field Road and Adeline Road during school hours. COUNCILORS DANBERG, NOEL AND SCHWARTZ, requesting analysis of parking on Warren Street, Newton Centre, and possible changes to current parking regulations to make the street safer and easier for trash pick-up and emergency vehicles to navigate the street. COURTNEY GOLDWASSER, 151 Oakdale Road, requesting a parking restriction 7:00 a.m. to 4:00 p.m., Monday to Friday only to deter commuter parking. a) Woodcliff Road where it meets TC Route 9 up to #120 Woodcliff Road. b) Oakdale Road from # 147 to 19 18 #151. X 6 DAVID KOSES, TRANSPORTATION COORDINATOR, requesting to update the TPR to include the full traffic signal located at the intersection of Nahanton Street and Winchester Street. This item											
3.21. 80- 19 18 Road and Adeline Road during school hours. COUNCILORS DANBERG, NOEL AND SCHWARTZ, requesting analysis of parking on Warren Street, Newton Centre, and possible changes to current parking regulations to make the street safer and easier for trash pick-up and emergency vehicles to navigate the street. X 66 COURTNEY GOLDWASSER, 151 Oakdale Road, requesting a parking restriction 7:00 a.m. to 4:00 p.m., Monday to Friday only to deter commuter parking. a) Woodcliff Road where it meets TC Route 9 up to #120 Woodcliff Road. b) Oakdale Road from # 147 to #151. DAVID KOSES, TRANSPORTATION COORDINATOR, requesting to update the TPR to include the full traffic signal located at the intersection of Nahanton Street and Winchester Street. This item											
19 18 school hours. COUNCILORS DANBERG, NOEL AND SCHWARTZ, requesting analysis of parking on Warren Street, Newton Centre, and possible changes to current parking regulations to make the street safer and easier for trash pick-up and emergency vehicles to navigate the street. COURTNEY GOLDWASSER, 151 Oakdale Road, requesting a parking restriction 7:00 a.m. to 4:00 p.m., Monday to Friday only to deter commuter parking. a) Woodcliff Road where it meets TC Route 9 up to #120 Woodcliff Road. b) Oakdale Road from # 147 to 19 18 #151. DAVID KOSES, TRANSPORTATION COORDINATOR, requesting to update the TPR to include the full traffic signal located at the intersection of Nahanton Street 3.21. 8- and Winchester Street. This item	2 24										
COUNCILORS DANBERG, NOEL AND SCHWARTZ, requesting analysis of parking on Warren Street, Newton Centre, and possible changes to current parking regulations to make the street safer and easier for trash 18 navigate the street. COURTNEY GOLDWASSER, 151 Oakdale Road, requesting a parking restriction 7:00 a.m. to 4:00 p.m., Monday to Friday only to deter commuter parking. a) Woodcliff Road where it meets TC Route 9 up to #120 Woodcliff Road. b) Oakdale Road from # 147 to 19 18 #151. DAVID KOSES, TRANSPORTATION COORDINATOR, requesting to update the TPR to include the full traffic signal located at the TC intersection of Nahanton Street 3.21. 8- and Winchester Street. This item						Y					Ω
AND SCHWARTZ, requesting analysis of parking on Warren Street, Newton Centre, and possible changes to current parking regulations to make the street safer and easier for trash pick-up and emergency vehicles to 19 18 navigate the street. X 6 COURTNEY GOLDWASSER, 151 Oakdale Road, requesting a parking restriction 7:00 a.m. to 4:00 p.m., Monday to Friday only to deter commuter parking. a) Woodcliff Road where it meets TC Route 9 up to #120 Woodcliff Road. b) Oakdale Road from #147 to 19 18 #151. X 6 DAVID KOSES, TRANSPORTATION COORDINATOR, requesting to update the TPR to include the full traffic signal located at the TC intersection of Nahanton Street and Winchester Street. This item	13	10				Λ					- 0
analysis of parking on Warren Street, Newton Centre, and possible changes to current parking regulations to make the street safer and easier for trash pick-up and emergency vehicles to navigate the street. COURTNEY GOLDWASSER, 151 Oakdale Road, requesting a parking restriction 7:00 a.m. to 4:00 p.m., Monday to Friday only to deter commuter parking. a) Woodcliff Road where it meets TC Route 9 up to #120 Woodcliff Road. b) Oakdale Road from # 147 to 19 18 #151. DAVID KOSES, TRANSPORTATION COORDINATOR, requesting to update the TPR to include the full traffic signal located at the TC intersection of Nahanton Street 3.21. 8- and Winchester Street. This item											
possible changes to current parking regulations to make the street safer and easier for trash pick-up and emergency vehicles to 19 18 navigate the street.											
parking regulations to make the street safer and easier for trash pick-up and emergency vehicles to navigate the street. COURTNEY GOLDWASSER, 151 Oakdale Road, requesting a parking restriction 7:00 a.m. to 4:00 p.m., Monday to Friday only to deter commuter parking. a) Woodcliff Road where it meets TC											
TC Street safer and easier for trash pick-up and emergency vehicles to 19 18 navigate the street. X 6 COURTNEY GOLDWASSER, 151 Oakdale Road, requesting a parking restriction 7:00 a.m. to 4:00 p.m., Monday to Friday only to deter commuter parking. a) Woodcliff Road where it meets TC Route 9 up to #120 Woodcliff Road. b) Oakdale Road from # 147 to 5 19 18 #151. X 6 DAVID KOSES, TRANSPORTATION COORDINATOR, requesting to update the TPR to include the full traffic signal located at the intersection of Nahanton Street and Winchester Street. This item											
3.21. 78- pick-up and emergency vehicles to 19 18 navigate the street. X 6 COURTNEY GOLDWASSER, 151 Oakdale Road, requesting a parking restriction 7:00 a.m. to 4:00 p.m., Monday to Friday only to deter commuter parking. a) Woodcliff Road where it meets TC Route 9 up to #120 Woodcliff Road. b) Oakdale Road from # 147 to 19 18 #151. X 6 DAVID KOSES, TRANSPORTATION COORDINATOR, requesting to update the TPR to include the full traffic signal located at the intersection of Nahanton Street 3.21. 8- and Winchester Street. This item		т.									
19 18 navigate the street. X 6 COURTNEY GOLDWASSER, 151 Oakdale Road, requesting a parking restriction 7:00 a.m. to 4:00 p.m., Monday to Friday only to deter commuter parking. a) Woodcliff Road where it meets TC Route 9 up to #120 Woodcliff Road. b) Oakdale Road from # 147 to 19 18 #151. X 6 DAVID KOSES, TRANSPORTATION COORDINATOR, requesting to update the TPR to include the full traffic signal located at the intersection of Nahanton Street and Winchester Street. This item	3 21										
COURTNEY GOLDWASSER, 151 Oakdale Road, requesting a parking restriction 7:00 a.m. to 4:00 p.m., Monday to Friday only to deter commuter parking. a) Woodcliff Road where it meets TC Route 9 up to #120 Woodcliff Road. 3.21. 81- b) Oakdale Road from # 147 to 19 18 #151. DAVID KOSES, TRANSPORTATION COORDINATOR, requesting to update the TPR to include the full traffic signal located at the intersection of Nahanton Street 3.21. 8- and Winchester Street. This item			, · · · · · · · · · · · · · · · · · · ·			Х					6
Oakdale Road, requesting a parking restriction 7:00 a.m. to 4:00 p.m., Monday to Friday only to deter commuter parking. a) Woodcliff Road where it meets TC Route 9 up to #120 Woodcliff Road. 3.21. 81- b) Oakdale Road from # 147 to b) Oakdale Road from # 147 to to to update the TPR to include the full traffic signal located at the intersection of Nahanton Street and Winchester Street. This item											Ū
p.m., Monday to Friday only to deter commuter parking. a) Woodcliff Road where it meets TC Route 9 up to #120 Woodcliff Road. b) Oakdale Road from # 147 to 19 18 #151. X 6 DAVID KOSES, TRANSPORTATION COORDINATOR, requesting to update the TPR to include the full traffic signal located at the intersection of Nahanton Street 3.21. 8- and Winchester Street. This item											
deter commuter parking. a) Woodcliff Road where it meets TC Route 9 up to #120 Woodcliff Road. 3.21. 81- b) Oakdale Road from # 147 to 19 18 #151. X 6 DAVID KOSES, TRANSPORTATION COORDINATOR, requesting to update the TPR to include the full traffic signal located at the TC intersection of Nahanton Street 3.21. 8- and Winchester Street. This item			, .								
Woodcliff Road where it meets TC Route 9 up to #120 Woodcliff Road. 3.21. 81- b) Oakdale Road from # 147 to 19 18 #151. X 6 DAVID KOSES, TRANSPORTATION COORDINATOR, requesting to update the TPR to include the full traffic signal located at the TC intersection of Nahanton Street 3.21. 8- and Winchester Street. This item											
TC Route 9 up to #120 Woodcliff Road. 3.21. 81- b) Oakdale Road from # 147 to 19 18 #151. X 6 DAVID KOSES, TRANSPORTATION COORDINATOR, requesting to update the TPR to include the full traffic signal located at the intersection of Nahanton Street 3.21. 8- and Winchester Street. This item											
3.21. 81- b) Oakdale Road from # 147 to 19		TC									
19 18 #151. X 6 DAVID KOSES, TRANSPORTATION COORDINATOR, requesting to update the TPR to include the full traffic signal located at the intersection of Nahanton Street 3.21. 8- and Winchester Street. This item	3.21		<u>-</u>								
DAVID KOSES, TRANSPORTATION COORDINATOR, requesting to update the TPR to include the full traffic signal located at the TC intersection of Nahanton Street 3.21. 8- and Winchester Street. This item					Х						6
update the TPR to include the full traffic signal located at the TC intersection of Nahanton Street 3.21. 8- and Winchester Street. This item											
traffic signal located at the TC intersection of Nahanton Street 3.21. 8- and Winchester Street. This item			COORDINATOR, requesting to								
TC intersection of Nahanton Street 3.21. 8- and Winchester Street. This item											
3.21. 8- and Winchester Street. This item		TC									
	3 21										
	19	19	makes no change in the field.			Х					8

Ward
7
7
7
7
7
7
_
3
6
6
6
+ 3
2
and
, 44

								_		
				N		Approve				
				Α		as	_			
			Hold	N	Approve	Amended	Deny	Trial	Appeal	Ward
Date	#	Description	15	1	73	2	4	14	0	
Date	#	Description JASON SOBEL, DIRECTOR OF	15	4	13		4	14	U	
		TRANSPORTATION OPERATIONS								
		AND DAVID KOSES,								
		TRANSPORTATION								
	тс	COORDINATOR, requesting to add								all
4.11.	10-	the list of fire lanes into the Traffic								ward
19	19	and Parking Regulations (TPR).			Х					S
_		DAVID KOSES, TRANSPORTATION								
		COORDINATOR, requesting to add								
		the existing stop signs located at								
	TC	Park Street and Franklin Street into								
4.11.	13-	the TPR. This item fixes an error								
19	19	and makes no change in the field.			Х					7
		JASON SOBEL, DIRECTOR OF								
		TRANSPORTATION OPERATIONS,								
		requesting review and potential								
		change to the mix of long-term and								
	TC	short-term metered parking spaces								
4.11.	15-	along Washington Street in the								
19	19	vicinity of Harvard Street.	X					X		2
5.16.		JINI FAIRLEY, ADA								
19		COORDINATOR, on behalf of								
and	AP	Newton residents requesting an								
10.24	2-	accessible parking space in front								
.19	19	of CVS at 1199 Centre Street.	Х		Х			Х		6
		MELVYN BERGER, 251 Mill Street,								
		requesting a) 2-hour parking								
		restriction, both sides, school days								
		on Bullough Park between Mill								
		Street and Dexter Road to deter								
	TC	student parking and b) no parking								
5.16.	3-	within 20-feet of Bullough Park and			v					2
19	19	Mill Street intersection.			Х					2
		DAVID KOSES, TRAFFIC COUNCIL								
		CHAIR, requesting revision to the								
		Traffic and Parking Regulations as related to the Carr School Parking								
		District on Nevada Street								
		(California to Churchill) and								
		Linwood Avenue (Crafts to								
		Melville), including but not limited								
		to the following: changing the								
		name of the Parking District,								
		removing access restrictions onto								
		Nevada Street, adding a blue zone								
		on Nevada Street, removing the								
		bus zones from Nevada Street, and								
	тс	possible modifications to other								1
5.16.	14-	parking and permit override								and
19	19	regulations within the District.			Х					2

	ı	1								
				N		Approve				
			Hala	A		as	D	Tailed	A	VA/ - m-l
			Hold	N	Approve	Amended	Deny	Trial	Appeal	Ward
Date	#	Description	15	1 4	73	2	4	14	0	
Date	#	COUNCILORS, RICE, DOWNS,	13	4	13		4	14	U	
		NOEL, CROSSLEY AND DANBERG,								
		requesting to add Bowdoin Street								
		(Forest to Lincoln) into the new								
		Newton Highlands Parking								
		District. This would provide for								
		permits available to residents of								
	TC	the street, plus a limited number of								
5.16.	22-	non-residents, which would								
19	19	override the posted time limits.		Х						6
		COUNCILORS, RICE, DOWNS,								
		NOEL, CROSSLEY AND DANBERG,								
		requesting to add Chester Street								
		(Forest to Lincoln) into the new								
		Newton Highlands Parking								
		District. This would provide for								
		permits available to residents of								
	TC	the street, plus a limited number of								
5.16.	21-	non-residents, which would								
19	19	override the posted time limits.			Х					6
		COUNCILORS, RICE, DOWNS,								
		NOEL, CROSSLEY AND DANBERG,								
		requesting to add Erie Avenue into								
		the new Newton Highlands Parking								
		District. This would provide for								
		permits available to residents of								
	TC	the street, plus a limited number of								
5.16.	20-	non-residents, which would								
19	19	override the posted time limits.			X					6
		COUNCILORS, RICE, DOWNS,								
		NOEL, CROSSLEY AND DANBERG,								
		requesting to add Hartford Street								
		into the new Newton Highlands								
		Parking District. This would								
		provide for permits available to								
		residents of the street, plus a								
E 40	TC	limited number of non-residents,								
5.16.	19-	which would override the posted			v					_
19	19	time limits.			Х					6
		COUNCILORS, RICE, DOWNS,								
		NOEL, CROSSLEY AND DANBERG,								
		requesting to add Standish Street								
		into the new Newton Highlands Parking District. This would								
		provide for permits available to								
		residents of the street, plus a								
	тс	limited number of non-residents,								
5.16.	18-	which would override the posted								
19	19	time limits.			Х					6
13	13	umo minto.	<u> </u>		^	I			<u> </u>	U

				1	1	1 _			1	
				N		Approve				
				A	•	as		T -1-1		107 1
			Hold	N	Approve	Amended	Deny	Trial	Appeal	Ward
Date	#	Description	15	1 4	73	2	4	14	0	
Date	#	Description DAVID KOSES, TRAFFIC COUNCIL	15	4	/3		4	14	U	
		CHAIR, requesting to add language								
		to TPR-205, TPR-206, TPR-207 and								
		TPR-208 to allow residents living in								
		housing units on streets or street								
		segments included in a								
		neighborhood parking district								
		which abut more than one street to								
		choose which of the abutting								
	тс	streets the resident parking								2, 4
5.16.	17-	permits and/or visitor parking								and
19	19	permits shall be valid.			Х					5
6.13.										
19 &	TC	JANE BREARLEY, 11 Cliff Road,								
9.19.	7-	requesting Cliff Road be changed								
19	19	to a one-way street.	Х		Х			Х		5
		CAPTAIN ANASTASIA, requesting								
		implementation of a one side								
	TC	parking restriction on Withington								
6.13.	16-	Road to allow school bus access								
19	19	without difficulty.			Х					2
		WARD 6 COUNCILORS, on behalf								
		of Philip Hanser requesting a stop								
		sign or a yield sign at the junction								
	TC	of Herrick Road and Union Street								
6.13.	23-	for cars descending from Herrick								
19	19	Road onto Union Street.			Х					6
		COUNCILORS ALBRIGHT, NOEL,								
		SCHWARTZ AND DANBERG,								
		requesting to discuss and possibly								
		change the Traffic and Parking								
		Regulations (TPR) for following								
		area: Judith Road, both sides,								
0.40		entire length. This area is currently								
6.13.		included in the TPR as resident-								
19	тс	only parking, but this restriction causes a hardship to some								
and 11.14	29-	residents and may no longer be								
.19	19	needed	х		Х			х		6
.13	13	COUNCILORS ALBRIGHT, NOEL,								- 0
		SCHWARTZ AND DANBERG,								
		requesting to discuss and possibly								
		change the Traffic and Parking								
		Regulations (TPR) for following								
		area: Brentwood Avenue between								
		Walnut Street and Judith Road.								
6.13.		This area is currently included in								
19		the TPR as resident-only parking,								
and	TC	but this restriction causes a								
11.14	32-	hardship to some residents and								
.19	19	may no longer be needed.	Х		Х			Х		6

				N		Approve				
				Α		as				
			Hold	N	Approve	Amended	Deny	Trial	Appeal	Ward
Date	#	Description	15	1 4	73	2	4	14	0	
Duto	"	COUNCILORS ALBRIGHT, NOEL,		_						
		SCHWARTZ AND DANBERG,								
		questing to discuss and possibly								
		change the Traffic and Parking Regulations (TPR) for following								
		area: Garland Road, west side,								
		between Beacon Street and								
		Brentwood Avenue. This area is								
6.13.		currently included in the TPR as								
19		resident-only parking, but this								
and 11.14	TC 30-	restriction causes a hardship to								
.19	19	some residents and may no longer be needed	х		Х			Х		6
	1.0	TC31-19 COUNCILORS ALBRIGHT,			X			Λ_		J
		NOEL, SCHWARTZ AND								
		DANBERG, requesting to discuss								
		and possibly change the Traffic								
		and Parking Regulations (TPR) for								
		following area: Carthay Circle, both sides, entire length. This area is								
		currently included in the TPR as								
		resident-only parking, but this								
	TC	restriction causes a hardship to								
6.13.	31-	some residents and may no longer		١.,						
19	19	be needed		Х						6
		DAVID KOSES, TRANSPORTATION COORDINATOR on behalf of local								
		residents, requesting to change the								
		following regulation in the Traffic								
		and Parking Regulations for								
		Walnut Park: (4) Live parking: a)								
C 42	TC	North side, from a point 465 feet								
6.13. 19	33- 19	south of Waban Park southerly 200 feet.			Х					1
13	10	COUNCILOR NOEL, requesting to			X					
		make the temporary accessible								
	AP	parking space at 18-20 Coyne Road								
7.25.	3-	into a permanent accessible			v					_
19	19	parking space COUNCILORS KELLEY, COTE AND		<u> </u>	Х					5
		BROUSAL-GLASER, requesting to								
	тс	discuss and possibly implement a								
7.25.	27-	change to the parking regulations								
19	19	on Noble Street		Χ						3
		DAVID KOSES, TRAFFIC COUNCIL								
		CHAIR, requesting to make a								
		change to the Traffic and Parking Regulations for the entire								
		Washington Street corridor to								
	TC	make it simpler and easier to read.								
7.25.	40-	This change will make no change								1, 2,
19	19	to the posted signage in the field			Х					3, 4

				N		Approve				
				Α		as				
			Hold	N	Approve	Amended	Deny	Trial	Appeal	Ward
Date	#	Description	15	1	73	2	4	14	0	
		ISAAC PRIZANT,		-	- 10	_	-			
		TRANSPORTATION ENGINEER								
		AND NICOLE FREEDMAN,								
		DIRECTOR OF TRANSPORTATION PLANNING, requesting to modify								
		the parking regulations on								
		Washington Street (Saint James								
		Street to the Boston City Line), in								
		order to facilitate traffic calming								
		and to create bicycle lanes. The amount of parking on the street								
	тс	would be reduced, with parking								
7.25.	39-	generally alternating between the								
19	19	north and south side of the street			Х					1
		DAVID KOSES, TRAFFIC COUNCIL								
		CHAIR, requesting to add the traffic signal currently located at								
		the intersection of Nonantum Road								
		and Charlesbank Road into the								
		portion of the TPR that lists traffic								
		signals that are owned, operated								
	тс	and maintained by the state. Note that this item will fix an omission in								
7.25.	25-	the TPR and will make no change								
19	19	in the field			Х					1
		DAVID KOSES, TRAFFIC COUNCIL								
		CHAIR, requesting to add a No								
		Right on Red sign on Charlesbank Road, eastbound, onto Nonantum								
	тс	Road. Note that this item will fix an								
7.25.	24-	omission in the TPR and will make								
19	19	no change in the field			Х					1
		DAVID KOSES, TRAFFIC COUNCIL								
		CHAIR, requesting to change the TPR for Fellsmere Road, to indicate								
		that it is one-way from Dolphin								
	TC	Road to Mandalay Road. This item								
7.25.	38-	does not change anything in the								
19	19	field and fixes an error in the TPR.			Х					7
		DAVID KOSES, TRAFFIC COUNCIL								
		CHAIR, requesting to change the TPR for Heatherland Road, to								
		indicate that it is one-way from								
		Winchester Street to Upland								
7.05	TC	Avenue. This item does not								
7.25. 19	37- 19	change anything in the field and fixes an error in the TPR			Х					8
13	19	DAVID KOSES, TRAFFIC COUNCIL			^					
		CHAIR, requesting to change the								
		TPR for Newland Street to remove								
		it from the list of one-way streets.								
7.25.	TC 36-	This item does not change anything in the field and fixes an								
19	19	error in the TPR.			Х					4
			<u> </u>			I	l		I	-

				N		Approve				
				A		as				
			Hold	N	Approve	Amended	Deny	Trial	Appeal	Ward
Data	ш	Becamination	45	1	70	_		44		
Date	#	Description DAVID KOSES, TRAFFIC COUNCIL	15	4	73	2	4	14	0	
		CHAIR, requesting to modify Sec.								
		TPR-194. Time limits in municipal								
		off-street parking areas, to detail								
		the number of parking meters by								
	TC	time limit rather than the								1, 2,
7.25.	45-	percentage. This item makes no								3, 4,
19	19	changes in the field.			Х					6
		DAVID KOSES, TRAFFIC COUNCIL								
		CHAIR, on behalf of Robin Abber, requesting to add the blocks of								
		Woodward Street between Lincoln								
	тс	Street and Route 9 into the Newton								5
9.19.	46-	Highlands Parking District,								and
19	19	including 991-1005 Boylston Street.			X					6
		DAVID KOSES, TRANSPORTATION								
		COORDINATOR, requesting to add								
		a stop sign into the Traffic and								
		Parking Regulations (TPR) on Forest Street, eastbound and								
		westbound, at Chester Street, to								
		match the existing signage. This								
	TC	item will not change the existing								
9.19.	44-	signage on the street and fixes an								
19	19	omission in the TPR.			X					6
		JEFF LUBIN, 217 California Street,								
		requesting the reinstatement of the								
		following parking prohibitions on								
		California St a) North side, from a point 100 feet west of Los Angeles								
		Street westerly 115 feet. B) South								
		side, from Alison Street to a point								
	TC	125 feet westerly to accommodate								
9.19.	26-	parking for business customers.								
19	19	(Ward 1) (05/07/19 @ 1:11 PM]			Х					1
9.19.		THEODORE ORENSTEIN, 29 Ricker								
19	тс	Road, requesting a two-hour parking restriction between 7:00								
and 10.24	34-	a.m. to 6:00 p.m. to deter commuter								
.19	19	parking.	х		Χ					1
		ISAAC PRIZANT,								
		TRANSPORTATION ENGINEER,								
		requesting the right turn only lane								
		on Washington Street westbound								
9.19.	TC	at Jackson Road to be added to the								
9.19.	35- 19	Traffic & Parking Regulations (TPR).			Х					1
''	1.5	ISAAC PRIZANT, TRAFFIC								-
		ENINEER, on behalf of Ilana Streit,								
		requesting the addition of a stop								
		sign at the end of Warren St at the								
	TC	intersection of Langley Rd and at								
9.19.	42-	the end of Chase St at the								
19	19	intersection of Langley Rd.			Х					6

				N		Approve				
				A		as				
			Hold	N	Approve	Amended	Deny	Trial	Appeal	Ward
			Hola	1	Арріоче	Ameriaca	Delly	IIIai	Аррсаі	vvaru
Date	#	Description	15	4	73	2	4	14	0	
		ISAAC PRIZANT, TRAFFIC		-		_				
		ENINEER , requesting to approve a								
	TC	stop sign at the Long Meadow								
9.19.	50-	Road northbound approach to Old								
19	19	Farm Road			Х					8
		DAVID KOSES, TRANSPORTATION								
		COORDINATOR, Requesting to								
		modify the language in the TPR for								
		Central Street in Auburndale. This								
		item will not make any change to								
		the signage in the field and will fix								
		any mistakes in the TPR so that the								
	тс	TPR matches the existing posted								
9.19.	51-	signage and the Auburndale								
19	19	Village Parking District map.			Х					4
		DPW, requesting two dedicated								
		ADA parking stalls approximately								
		290-feet east of the Oak Street &								
		Chestnut Street intersection along								
		the northerly side of Chestnut								
		Street. The two stalls would be								
		placed on either side of a new								
		ADA, AAB and City of Newton								
		compliant curb cut that would								
		allow access to the reconstructed								
		sidewalk and to the two ADA								
		compliant entrances to #1234								
		Chestnut Street office building.								
	AP	DPW is requesting this to improve								
9.19.	4-	accessibility to the public								
19	19	sidewalks and office space.			Х					5
		DAVID KOSES, TRANSPORTATION								
		COORDINATOR, requesting a								
		review and possible change to the								
		parking regulations on the portion								
	TC	of Ricker Terrace located in								
10.24	64-	Newton, which may include permit								
.19	19	parking.		X						1
		DAVID KOSES, TRANSPORTATION								
		COORDINATOR, on behalf of the								
	TC	Brookline Fire Chief, requesting to								
10.24	43-	restrict parking on the portion of								
.19	19	Glenland Road located in Newton.			Х					7
		COUNCILORS COTE, KELLEY AND								
		BROUSAL-GLASER, requesting to								
		discuss and possibly change the								
	TC	parking regulations on Myrtle								
10.24	41-	Street to ensure safe access for								
.19	19	emergency vehicles.			X					3

						1 _				
				N		Approve				
				Α		as	_			
			Hold	N	Approve	Amended	Deny	Trial	Appeal	Ward
Dete	ш	Description	45	1	70			4.4		
Date	#	Description Description	15	4	73	2	4	14	0	
		COUNCILOR COTE, BROUSAL-								
		GLASER AND KELLEY, requesting to restrict parking at all times along								
		the south side of Watertown Street								
		between Dunstan Street and a								
		point 100' westerly, in order to								
	TC	improve sightlines for vehicles								
10.24	53-	turning from Dunstan Street onto								
.19	19	Watertown Street.			Х					3
		ISAAC PRIZANT, TRAFFIC								
		ENGINEER, requesting to approve								
	TC	a stop sign at the Albemarle Road								
10.24	58-	westbound approach to Eddy								
.19	19	Street.			Х					3
		DONALD GREEN, 4 Beecher Place,								
		requesting a parking prohibition								
	TC	135 feet south of Beecher Place								
11.14	63-	along the east side of Langley								
.19	19	Road for safety improvements.			Х					6
		ALEX DANNENBERG, 33 The								
		Ledges Road, requesting a parking								
		restriction on the west south side								
		of Bishopsgate Road between 131								
11.11	TC	Bishopsgate Road and Beacon								
11.14	49-	Street to enhance safety at the	V					V		-
.19	19	blind curve.	A					Α		
	AP	EDWARD CASTELLI, 91 Church								
11.14	5-	Street, requesting an accessible parking space in front of 91 Church								
.19	19	Street.					х			1
.13	13	DONNA VONA, 36 Silver Lake								-
	тс	Avenue, requesting the approval of								
11.14	53-	restricted parking to residents only								
.19	19	to enhance safety.		Х						1
		DR. THEO HILL, 48 Hollis Street,								
		requesting removal of the following								
		parking prohibitions on Hollis								
		Street a) Prohibited entire length,								
		south, west and north sides. b)								
		Two-hour limit, entire length, 7:00								
	TC	a.m. to 7:00 p.m., north, east and								
11.14	61-	south sides to accommodate								
.19	19	parking for homeowners.	X					X		1
		JESSE COREY, 64 Oak Cliff Road,								
		requesting removal of the 8:00 a.m.								
		to 4:00 p.m. parking restriction on								
40.40	TC	the west side of Oak Cliff Road								
12.19	4-	between Arden Road, and the			.,					
.19	19	northern end of Oak Cliff Road.			X					2

				N		Approve				
				A		as				
			Hold	N	Approve	Amended	Deny	Trial	Appeal	Ward
			11010	1	7.66.000	71111011010	2011	111611	7.1000000	77 0.1 0.1
Date	#	Description	15	4	73	2	4	14	0	
		DAVID KOSES, TRANSPORTATION								
		COORDINATOR, requesting to								
		modify the Traffic and Parking								
		Regulations to resolve an								
		inconsistency on the west side of								
		Lowell Street between Washington								
		Street and Foster Street. The TPR								
		currently include a parking								
		prohibition between Washington								
		Street and a point 310 feet								
	TC	northerly, as well as a two-hour								
12.19	28-	limit from a point 250 feet north of								
.19	19	Washington Street to Foster Street.				X				2
		COUNCILOR DOWNS, requesting								
		to restrict parking along Bullough								
		Park, west side, between								
	TC	Commonwealth Avenue and a								
12.19	70-	point approximately 100 or 125 feet								
.19	19	northerly.			Х					2
		CHERYL LAVOIE, 12 Henshaw								
		Place, requesting "No parking 8:00								
	TC	a.m. to 4:00 p.m., school days,								
12.19	67-	west side of Pershing Road" to								
.19	19	enhance safety.			Х					3
		ISAAC PRIZANT, CITY								
		TRANSPORTATION ENGINEER,								
	TC	requesting to approve a STOP sign								
12.19	71-	on the southbound Putnam Street								
.19	19	approach to Temple Street.			X					3
		DAVID KOSES, TRAFFIC COUNCIL								
		CHAIR, requesting to update Sec.								
		TPR-147 to include the stop sign								
		that is currently posted at Randlett								
		Park, westbound, at Waltham								
		Street. This item does not change								
	TC	anything in the street and corrects								
12.19	72-	an omission in the Traffic and								
.19	19	Parking Regulations.			Х					3
		DAVID KOSES, TRAFFIC COUNCIL								
		CHAIR, requesting to update Sec.								
		TPR-99 (Through travel prohibited)								
		to include the following posted								
		prohibition: Lowell Avenue,								
		southbound, crossing Walnut								
		Street and continuing onto Lowell								
	Τ.	Avenue. This item does not								
12.19	TC 73-	change anything in the street and corrects an omission in the Traffic								
					х					2
.19	19	and Parking Regulations.	<u> </u>		Ι Χ				<u> </u>	

			Hold	N A N	Approve	Approve as Amended	Deny	Trial	Appeal	Ward
Date	#	Description	15	1	73	2	4	14	0	
	тс	DAVID KOSES, TRAFFIC COUNCIL CHAIR, requesting to update Sec. TPR-87 (Left turns prohibited) to include the sign that is currently posted on Walnut Street, northbound, onto Lowell Avenue. This item does not change anything in the street and corrects								
12.19 .19	74- 19	an omission in the Traffic and Parking Regulations.				x				2
12.19 .19	TC 75-	DAVID KOSES, TRAFFIC COUNCIL CHAIR, requesting a new pedestrian-activated RRFB at the following location: Centre Street at a point 5 feet east of Pleasant Street			x	~				6
12.19 .19	TC 76- 19	DAVID KOSES, TRAFFIC COUNCIL CHAIR, requesting a new pedestrian-activated RRFB at the following location: Lincoln Street at a point 10 feet east of Chester Street			X					6
12.19 .19	TC 77- 19	DAVID KOSES, TRAFFIC COUNCIL CHAIR, requesting a new pedestrian-activated RRFB at the following location: Christina Street at a point 230 feet east of Needham Street			x					8