
236 Auburn - aerial

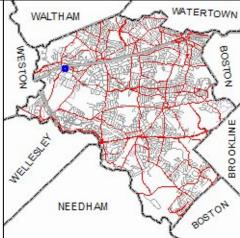


Property ID: Address: Owner: 43014 0016 236 AUBURN ST CITIZENS FOR AFFORDABLE HOUSING



MAP FOR REFERENCE ONLY NOT A LEGAL DOCUMENT

Because of different update schedules, current property assessments may not reflect recent changes to property boundaries. Check with the Assessors' Office to confirm boundaries uses at the time of assessment.



Property SBL 43014 0016 Property Address 236 AUBURN ST Land Use Pescr * THREE FAMILY

 Tax Bill Number
 2719789

 Zoning **
 MR1

 Map ID
 039SW

 Neighborhood
 5C

 Sale Date
 12/29/2016

 Sale Price
 \$900,000

 Legal Reference
 068683/0242

 Prior Sale Date
 11/12/2014

 Prior Sale Price
 \$100

 Prior Legal Reference
 064494/0022

Current Owner
CITIZENS FOR AFFORDABLE HOUSING

Prior Owner PEREL PETER

IN NEWTON DEV ORG INC 1075 WASHINGTON ST NEWTON, MA 02465

Residential Information

Style Colonial Story Height 2.5 Year Built 1861 Exterior Walls Clapboard Masonry/Trim None Foundation Brick/Fldstone **Roof Type** Gable Roof Material Asphalt Shingl **Attached Garage**

Rooms 12 Bedrooms 5 Baths 5 Half Baths

Bath Quality

House Size

Interior Condition

Finished Attic Area Unfinished Attic Area Basement Area Finished Basement Area

Half Baths
Heat Type Forced Air-Duc
Fuel Type Gas
Air Conditioning None
Fireplaces 1
Kitchen Quality Below Average

Below Average

3,429 sq ft

Fair

-Duc Recent Field Visit 2/16/2017 **Prior Field Visit** 10/14/2009

 Deck Area
 354 sq ft

 Porch Area
 185 sq ft

Enclosed Porch Basement Garage

Carport Area

Assessment History
FY 2017 \$882,400

\$809,500 FY 2016 FY 2015 \$756,500 FY 2014 FY 2013 \$717,500 \$717,500 FY 2012 \$717,500 FY 2011 \$717,600 FY 2010 FY 2009 \$732,200 \$770,700 FY 2008 \$770,700 FY 2007 \$756,900 FY 2006 \$734.900 \$713,500 FY 2005 FY 2004 \$618,800 FY 2003 FY 2002 \$542,800 \$542,800 \$408,800 FY 2001 FY 2000 \$373,300 **Land Information**

 Lot Size
 18,760 sq ft

 Frontage
 111 ft

 Zoning
 MR1

Apartment Information

 Studio
 0

 1 Bedroom
 0

 2 Bedroom
 4

 3 Bedroom
 4

 4 Bedroom
 0

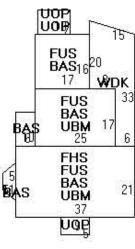
 Mixed 2 Bedroom
 0

Detached Structures (Data to right of category)

1,202 sq ft

Detached Garage Area Living Space in Garage Shed Area Tennis Courts Swimming Pool Cabana Area





Commercial: \$21.27

** For reference purposes only. Please check with Engineering Department for official zoning designation.

Date Printed Thursday, March 30, 2017
Fiscal Year 2017 Tax Rates: Residential: \$11.12

City of Newton Assessing Department Property Record Card

^{*} The land use and description listed here are for Assessing Department purposes based on historical records in the Assessing Department.

For an official ruling on the legal use of the property pursuant to the state building code and/or Newton Zoning Ordinances, contact the Inspectional Services Department.