

# Newton Zoning Redesign

Building Shape, Size, and Form in Neighborhoods and Village Centers

03.15.18

### Welcome!

- 6:35 **Zoning 101**
- 6:45 Building Shape, Size, and Form in Neighborhoods and Village Centers
- 7:20 Q&A
- 7:30 Table-top Sessions





## Zoning 101

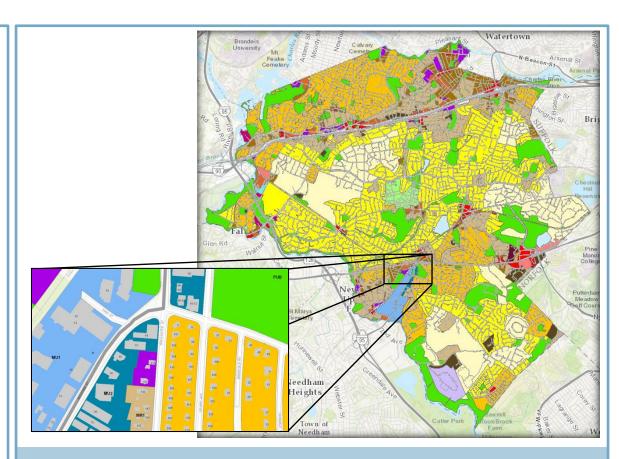
### Zoning Is...

Zoning shapes our city. It ensures that buildings and uses of land promote positive outcomes for the community and are consistent with the neighborhood context.

Zoning is the regulation of our built environment: types of buildings, their locations, and their uses.




- The Zoning Map
- The Zoning Ordinance
- Dimensional Requirements
- Development and Use Standards
- Decision Making Processes



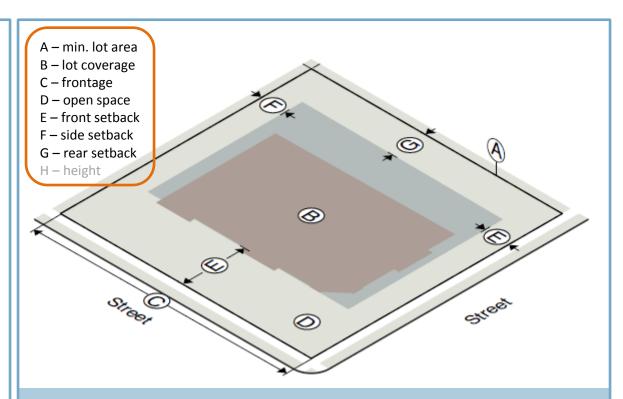
The Zoning Map divides the city into districts, each of which represents a different set of land uses and scales of building types.

- The Zoning Map
- The Zoning Ordinance
- Dimensional Requirements
- Development and Use Standards
- Decision Making Processes



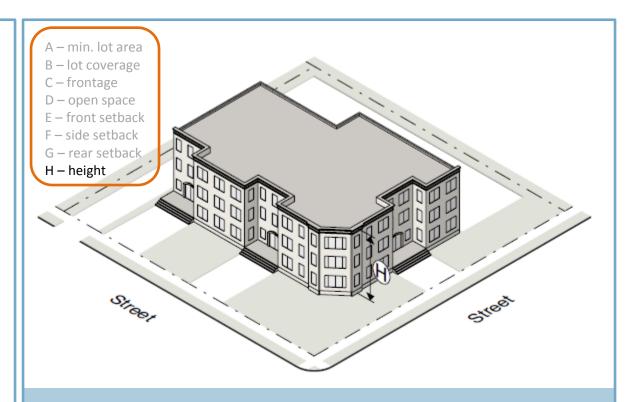
The Zoning Ordinance is the book of rules and regulations for how private property lots are divided, how buildings are constructed on those lots, and how those buildings are used.

- The Zoning Map
- The Zoning Ordinance
- Dimensional Requirements
- Development and Use Standards
- Decision Making Processes




Dimensional Requirements control the dimensions of private property lots and the buildings constructed on them, including: width and depth of properties, height and overall scale or mass of buildings, as well as how far buildings are from the street and from neighboring property lines.

- The Zoning Map
- The Zoning Ordinance
- Dimensional Requirements
- Development and Use Standards
- Decision Making Processes



Dimensional Requirements control the dimensions of private property lots and the buildings constructed on them, including: width and depth of properties, height and overall scale or mass of buildings, as well as how far buildings are from the street and from neighboring property lines.

- The Zoning Map
- The Zoning Ordinance
- Dimensional Requirements
- Development and Use Standards
- Decision Making Processes



#### For each use

- Define it. State Intent.
- Set standards Specific application materials, specific site layout standards, specific operations standards

- The Zoning Map
- The Zoning
   Ordinance
- Dimensional Requirements
- Development and Use Standards
- Decision Making Processes

Who approves? What standards for approval are applied?

#### **City Council**

e.g. Special Permit

Zoning Amendments

#### **Zoning Board of Appeals**

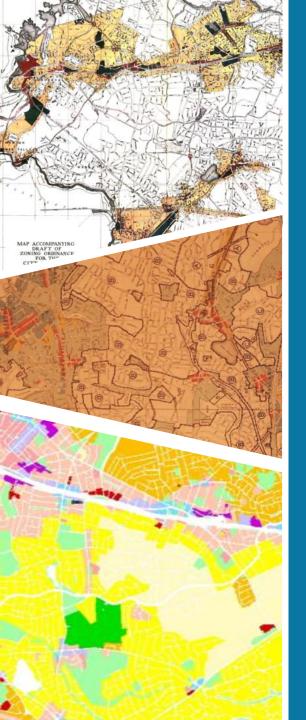
e.g. Variance

### **Inspectional Services Department**

e.g. Building Permit



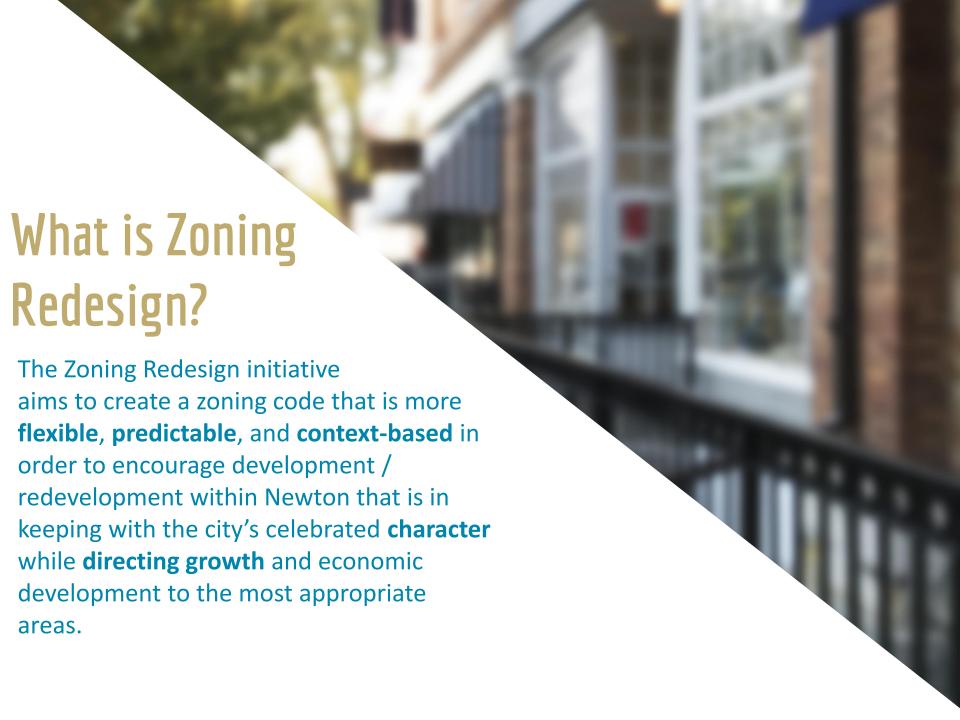
Decision Making Processes for applying the zoning rules are outlined in the ordinance as well.




# 30-Second History of Zoning in Newton

- 1922 First zoning code in Newton
- 1940 Introduce lot sizes & setbacks
- 1953 Increase required lot sizes
- 1987 Major reorganization, and update to commercial zones
- 2011 Zoning Reform Group
- 2015 Phase One completed
- 2018 Phase Two TODAY!

Current efforts





### The Pattern Book

The Pattern Book represents several months of effort collecting first-hand data and analysis. Final version forthcoming Spring 2018.

Complete draft online at:

www.courbanize.com/newtonzoning

### **Zoning Redesign Timeline**



# Zoning is our opportunity to shape the future of Newton

# Building Shape, Size, and Form in Neighborhoods, and Village Centers



March 15, 2018 6:30 - 8:00 p.m. Newton Free Library, 330 Homer Street


#### www.courbanize.com/newtonzoning

Zoning is one of the most important tools the City has to ensure that the basic design principles that define Newton's great villages and neighborhoods are maintained even as buildings change over time. In Newton's villages the streets are lined with open shopfronts and frequent building entrances that make for a lively and interesting pedestrian environment. For many of Newton's neighborhoods, there is a consistent context of building scale and setback that makes for a pleasing sense of community. In either of these environments, the architectural style and the building materials can vary, as long as these design principles are reinforced and maintained.

### What are the design principles that make for a great village center or neighborhood?

On March 15th, we will explore how Newton's Zoning Ordinance could:

- Maintain and enhance the great design found in many of the city's villages and neighborhoods.
- Introduce these same design principles into other parts of the city so that we improve our commercial areas and provide greater contextual consistency in neighborhoods as they change.
- Provide options for addressing the issue of tear-downs / mansionization in residential neighborhoods.
- Guide appropriate building forms in areas that transition between village centers, commercial areas, and neighborhoods.







### Zoning...

...is the rulebook that determines the shape, size, and form of new buildings and changes to existing buildings.









Neighborhoods

Village Centers

+

Commercial Corridors







Neighborhoods

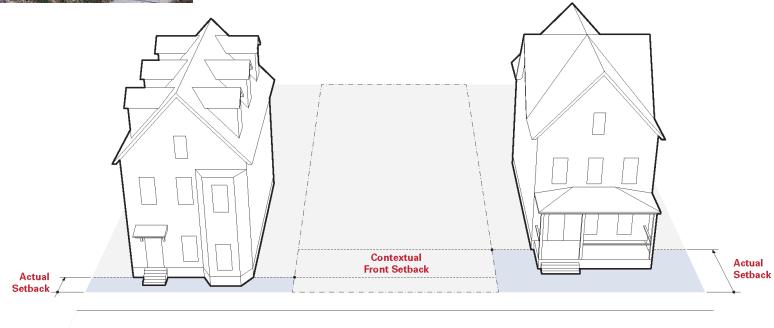
Village Centers Commerci Corridor






### The Trick or Treat Test





### Setbacks



### Character Features in Setback

### Neighborhood Design Policy

Goal: To promote compatibility in neighborhood design

- 1. Front doors for the "Trick-or-Treat" test
- 2. Update contextual front setbacks for neighborhood context
- 3. Character features in setback: porches, vestibules, front entries, cornices & trims



Zoning cannot stop tear downs altogether, but can regulate what gets rebuilt



### Large Houses









### Façade Treatment – Windows & Roof Line







Cottage

House

Large House

Lot size range

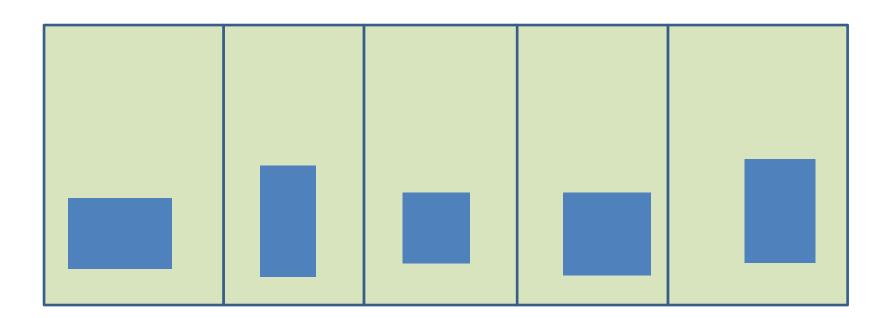
House width min/max

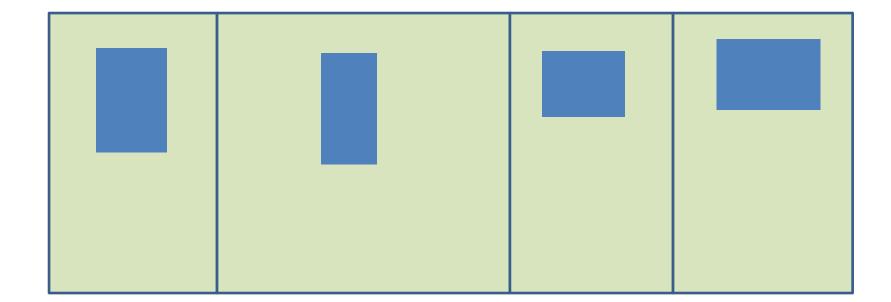
House depth min/max

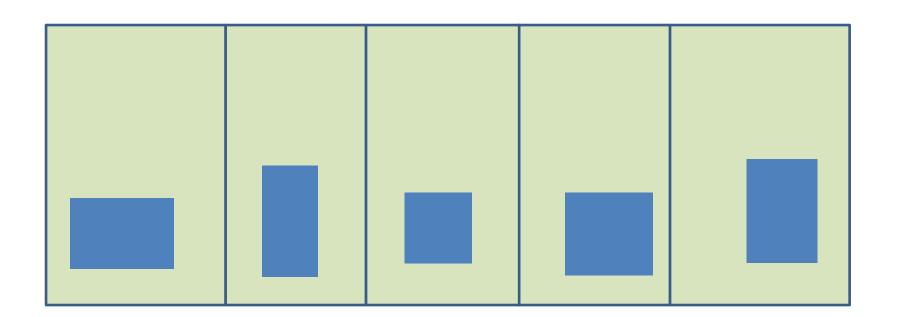
Height

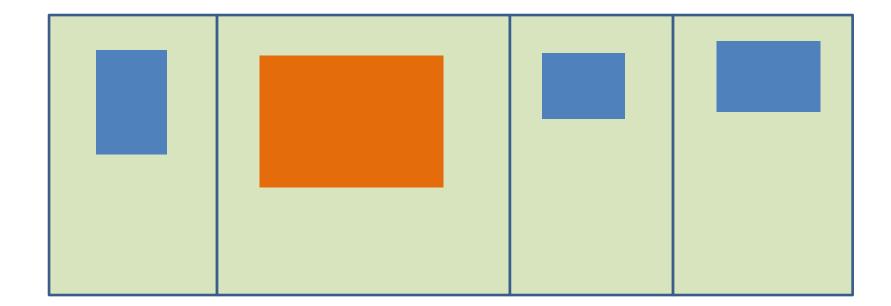
**Lot Coverage** 

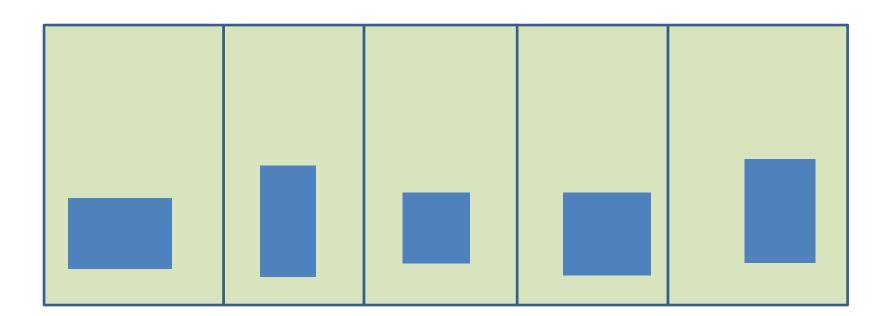
### Residential Building Types

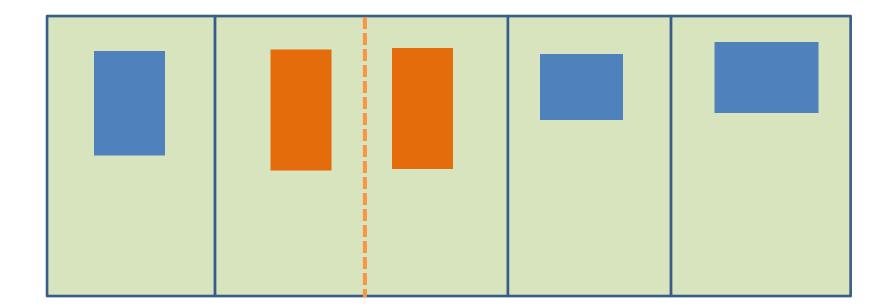















Flat roofs are an unintended consequence

### Large House Review



### Large House Policy

Goal: To promote compatible houses in neighborhoods and provide predictable outcome for the community

- 1. Disincentivize incompatible construction
  - Limit size of house that can be built by right & discourage bulky construction
  - Reduce minimum lot size to allow contextual building types
  - Eliminate unintended consequences i.e. pedestal houses, low pitched roof
  - Design Review










Neighborhoods

Village Centers


+

Commercial Corridors



Massing & Façade Treatment



















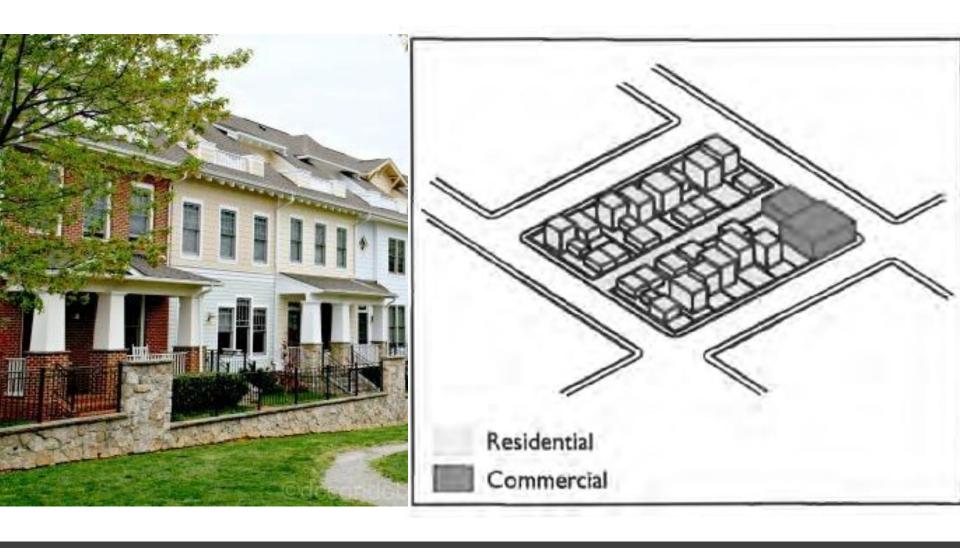
City of Toronto Archives | Fonds 1526, File 3, Item 25





### Lighting

Pedestrian entrances should be lit Parking lots need to be lit but at the right level



### **Transitions**



**Public Open Space** 







## Village Centers & Commercial Corridors Policy

Goal: Promote design excellence and compatibility with context for new and infill projects

- 1. Incorporate design elements into commercial zones (as is currently in MU4)
  - High percentage of transparency on ground floors
  - Sign reviews
  - Update lighting standards



# Village Centers & Commercial Corridors Policy

Goal: Promote design excellence and compatibility with context for new and infill projects

- 2. Be compatible with scale at transitions to residential neighborhoods
- 3. Require parking behind buildings & walk-up entrances from the street
- 4. Add design criteria for public open spaces






#### City of Newton Zoning Redesign Event Series: September 2017 - May 2018

Location: Newton Free Library, 330 Homer Street, Druker Auditorium\*

Time: 6:30 p.m. - 8:00 p.m.\*

RSVP online at www.courbanize.com/newtonzoning

Wednesday,
September 27th
Think Globally,
Act Locally:
Zoning for a
Sustainable
Newton



Thursday,
October 19th
Newton's
Advantage: Zoning
and Economic
Development

Wednesday,
November 29th
Cracking the
Code:
Understanding
Zoning for
Homeowners



Thursday,
December 14th
Housing for
Whom? Zoning,
Affordability,
and Fair Housing

Thursday,
January 18th
A parking Lot for
Goldilocks: Zoning for
Just the Right Size

Thursday,
February 15th
Tapping the
Creative
Economy: Zoning,
Arts, and
Artisans

Thursday,
March 15th
Building Shape,
Size, and Form in
Neighborhoods
and Village
Centers

Thursday, April 12th
What's the
Process? How Stuff
gets Built in
Newton

Thursday,
May 10th
A New Zoning
Map for Newton



\*All the events will be held at this location and time.

The location of this meeting is wheelchair accessible and reasonable accommodations will be provided to persons with disabilities who require assistance.

If you need a reasonable accommodation, please contact the city of Newton's ADA/Sec. 504 Coordinator, Jini Fairley, at least two business days in advance of the meeting: jfairley@newtonma.gov or (617) 796-1253.

The city's TTY/TDD direct line is: 617-796-1089. For the Telecommunications Relay Service (TRS), please dial 711.

