Newton Parks & Recreation Commission | May 20, 2019









BASIC FACTS

- The Levingston Cove landscape is seriously degraded.
- The last attempt at improvements were not successful.


















































BASIC GOALS

- Ensure through pedestrian movement.
- Preserve and enhance opportunities for passive recreation and fishing.
- Improve how stormwater moves through and is collected on site.
- Create a landscape that is stable and sustainable.
- Enhance and protect views.
- Improve water quality.
- Ensure accessibility across the site.





WHAT WE HEARD

- Limit vertical elements.
- Keep it simple; keep it natural.
- Preserve the flow from Lake Avenue to the Crystal Lake edge.
- Improve accessibility.
- Cantilevered overlook deck expands access and use of the park.
- Height of plantings along the road edge should allow for visibility across the park, but also direct pedestrian traffic along pathways.
- Pedestrian traffic funnels from Lakewood Ave.
- Add terraced walls in the landscape to mitigate erosion issues.
- Make the secondary pathway more direct.





EXISTING CONDITIONS PLAN







PREFERRED PLAN - UPDATED








EXISTING FISHING WALL







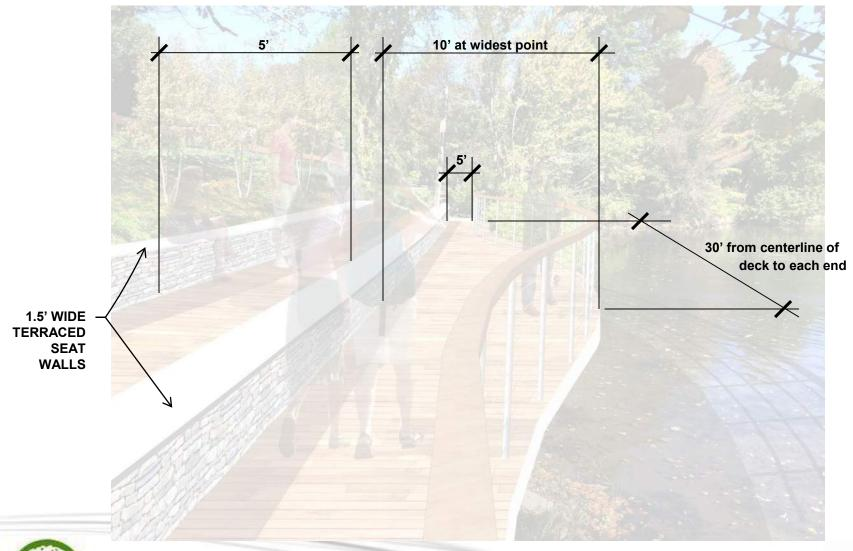
PROPOSED OVERLOOK DECK





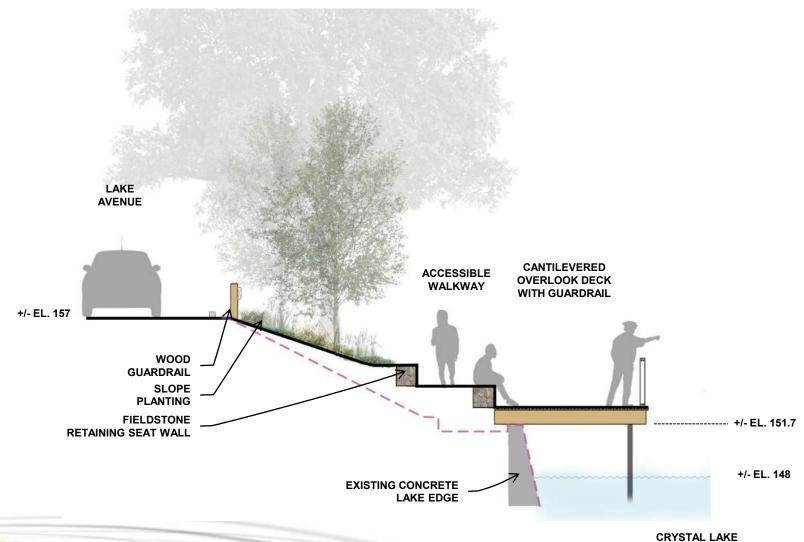


PROPOSED OVERLOOK DECK: 500 sf





PREFERRED PLAN – SECTION A







EXISTING SHORELINE ACCESS AREA







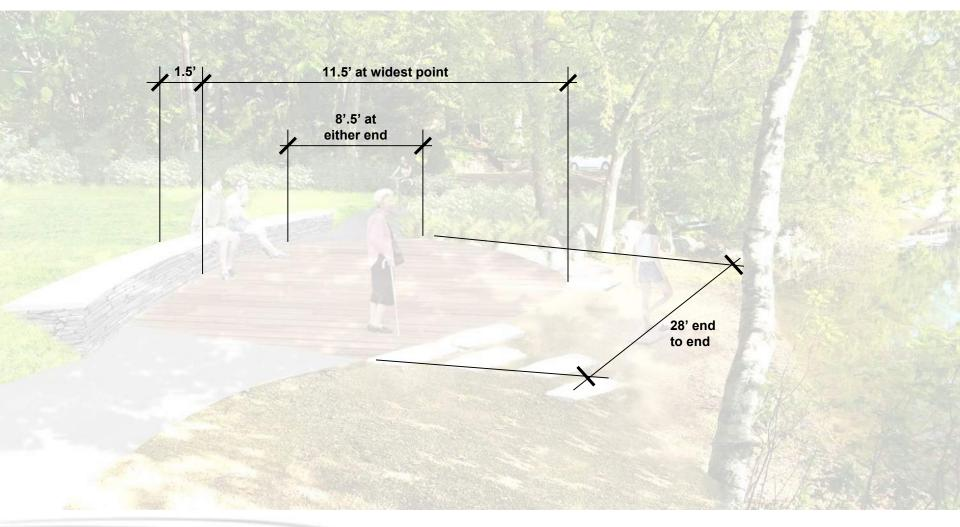
PROPOSED SHORELINE ACCESS AREA







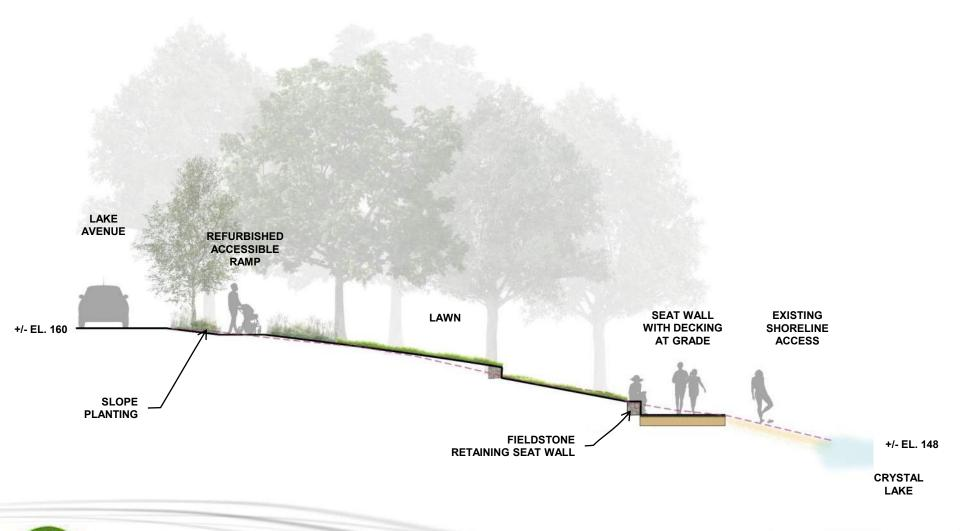
PROPOSED SHORELINE ACCESS AREA: +/- 300 sf







PREFERRED PLAN – SECTION B







PREFERRED PLAN: MATERIAL SELECTIONS
















PREFERRED PLAN: RAIN GARDEN / INFILTRATION AREA











PREFERRED PLAN: SHORELINE













Questions | Comments



