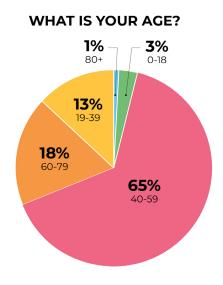
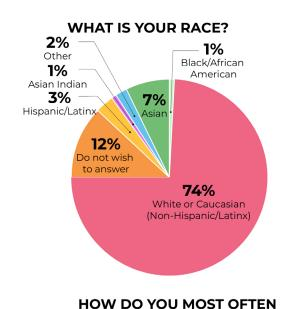
APPENDIX

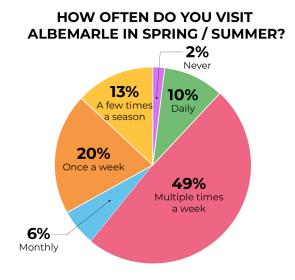
SURVEY RESULTS

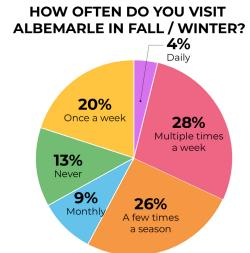
PERMITTED FIELD USAGE DATA

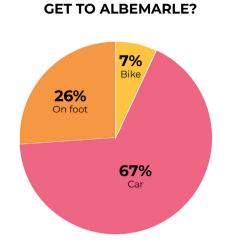
Newton's Parks, Recreation & Culture, in collaboration with the Friends of Albemarle, conducted a survey from February 22, 2022 through March 13/22. The survey was circulated widely and there were 1,564 responses. Weston & Sampson analyzed the data and created the following graphs and charts displaying the data.

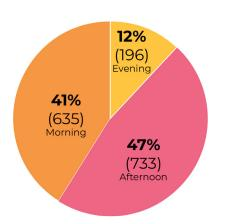






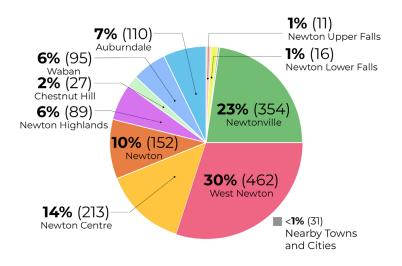




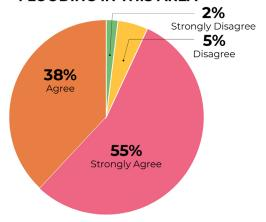


WHAT TIME OF DAY DO YOU VISIT?

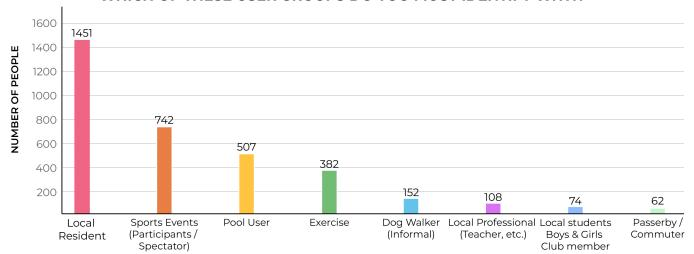
WHAT IS YOUR HOME ZIP CODE?



PLANS FOR ALBEMARLE SHOULD INCLUDE THE IMPACTS OF CLIMATE CHANGE AND FLOODING IN THIS AREA



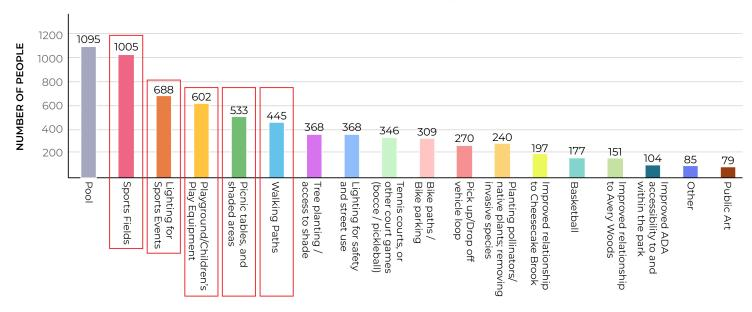
WHICH OF THESE USER GROUPS DO YOU MOST IDENTIFY WITH?



Top 5 Community Survey Park Priorities

- Sports Fields
- Lighting
- Playgrounds
- Shaded Picnic Tables
- Walking Paths

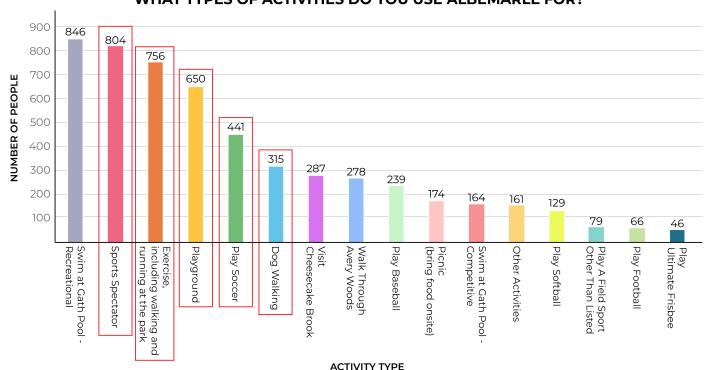
WHAT ARE YOUR TOP 5 PRIORITIES FOR THIS AREA?



Top 5 Community Survey Park Activities

- Sports Spectator
- Exercise (Walking, Running, etc.)
- Playgrounds
- Play Soccer
- Dog Walking

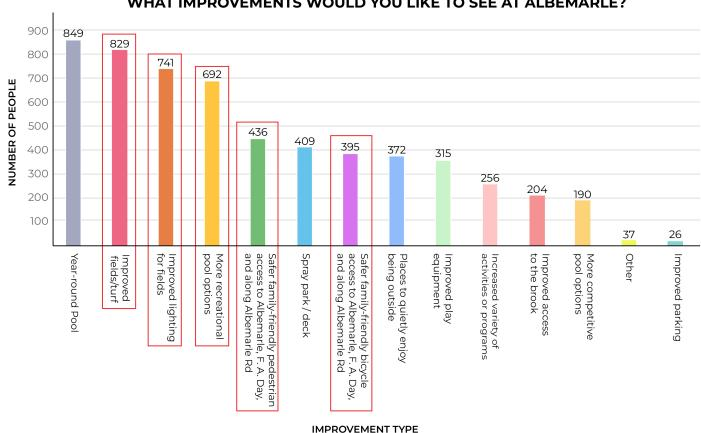
WHAT TYPES OF ACTIVITIES DO YOU USE ALBEMARLE FOR?



Top 5 Community Survey Park Improvements


- **Sports Fields**
- Improved Lighting
- More Recreational Pool Option
- Safer Pedestrain Access
- Safer Bicycle Access

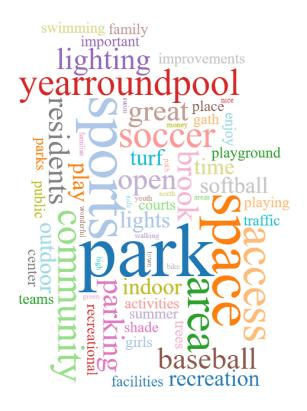
WHAT IMPROVEMENTS WOULD YOU LIKE TO SEE AT ALBEMARLE?



WHAT WOULD MAKE YOU USE ALBEMARLE MORE?

PLEASE SHARE ANY ADDITIONAL THOUGHTS OR IDEAS FOR THE FUTURE OF ALBEMARLE PARK





PERMITTED FIELD USAGE DATA FOR YOUTH SPORT GROUPS

ANNUAL HOURS OF PERMITTED FIELD USAGE AT ALBEMARLE

